

climate change initiative

→ WATER VAPOUR

ESA CCI Water Vapour (WV_cci)

Phase 1 Overview

Michaela I. Hegglin (University of Reading)
Marc Schröder (Deutscher Wetterdienst)
on behalf of the entire WV_cci science consortium



ESA UNCLASSIFIED - For Official Use





WV_cci project partners / team



KO (first phase): CCN2 until

May 2018

December 2021

Work in progress



Prime Contractor



University of Leicester



DWD



Tele spazio **VEGAUK**



Brockmann Consult



Spectral Earth



University of Versailles



BIRA-IASB



KIT



University of Toronto



STFC



University of Vigo

Consortium

ESA UNCLASSIFIED - For Official Use ESA | 01/01/2016 | Slide 2







































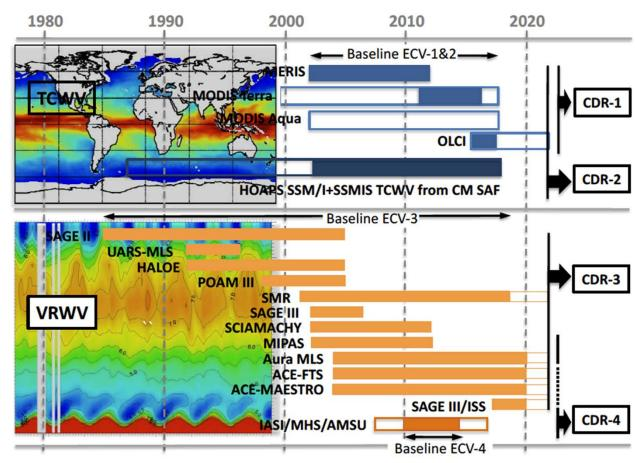




Total Column Products

from microwave and near infrared imagers, in close cooperation with EUMETSAT CM SAF.

Vertically Resolved (Profile) Products for the stratosphere (2D) from 12 limb sounder instruments, and upper troposphere/lower stratosphere (3D) from a combined Aura-MLS/MIPAS/IMS product.



ESA UNCLASSIFIED - For Official Use

LUA [01/01/2010 | Slide 3































SCIENCE HIGHLIGHTS



4 datasets finalised and partially published:

• CDR-1: CCI TCWV-land* 2002-2017

CDR-2: CCI/CM SAF TCWV-global (COMBI)*
 2002-2017

• CDR-3: CCI WV-strato 1985-2019

• CDR-4: CCI WV-UTLS (prototype version) 2010-2014

- 5 published papers, 1 paper submitted, 2 papers in preparation
- 22 oral presentations at international conferences and workshops
- 8 poster presentations at international conferences and workshops

*Note that CDR-1 and CDR-2 are available on request from the project. CDR-2 will be released by CM SAF.

ESA UNCLASSIFIED - For Official Use





























General project achievements



- 10 Progress Meetings & 3 Annual Review Meetings
- Participation 3 Colocation (2019/2020/2021) & 3 CMUG meetings (2018/2019/2021)
- WV_cci webpage design & continuous updates
- Input to CSWG, DEWG, CMUG & other CCI activities
- Review of IPCC AR6 chapters
- Support to add TCWV CDR into ESMValTool
- Contribution to the public consultation on GCOS requirements
- Video interview on atmospheric composition for COP.

ESA UNCLASSIFIED - For Official Use























Specific project achievements



- Established and updated water vapour user requirements
 - → WV_cci User Survey (2018) & User Workshop (2021)
- New algorithm development for both retrievals and merging
- Design of production system and production of four WV CDRs.
- Extended validation of input and merged CDRs with multiple reference datasets (CCMs, GCMs & NWP models, and observations)
- First attempt to uncertainty characterisation
- Finalised four user case studies.
- Produced comprehensive documentation / WV_cci deliverables:
 - PSD, DARD, PVP, PVASR, SSD, SVR, SRD, CRDP, PUG, PVIR part 1
 - updates in progress: CAR, PVIR, ATBD, ADP, E3UB, publications
 - Meeting minutes, MPRs, and QPRs

ESA UNCLASSIFIED - For Official Use



















PVIR Part I (TCWV): currently under review

PVIR Part II (vertically resolved data): currently prepared (not yet submitted)

Results below are just a snapshot and not complete, neither in terms of references/comparisons nor in terms of metric.

ESA UNCLASSIFIED - For Official Use



























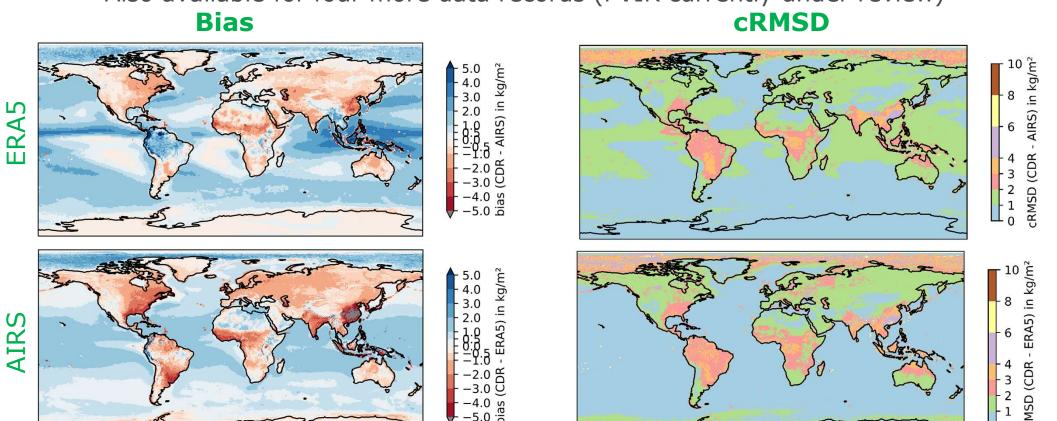


ESA UNCLASSIFIED - For Official Use

TCWV - validation



Also available for four more data records (PVIR currently under review)



European Space Agency



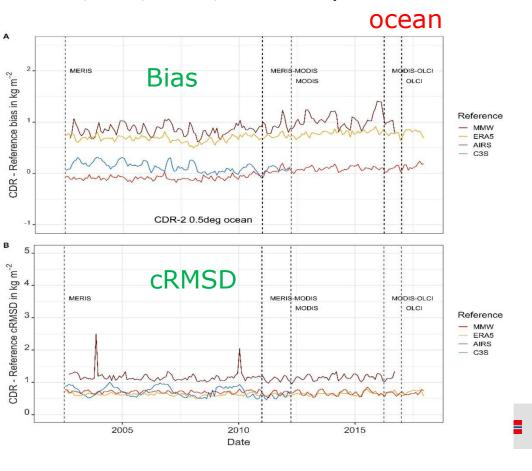
TCWV - validation

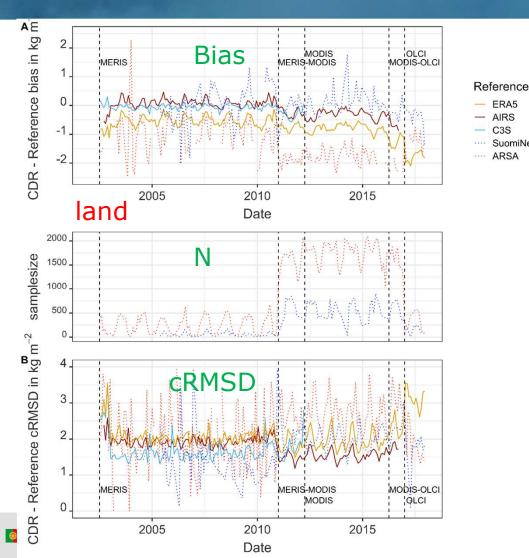


ERA5 **AIRS**

C3S SuomiNet

Time series of bias and cRMSD over ocean (REMSS, ERA5, AIRS, C3S) and land (ERA5, AIRS, C3S, ARSA, SuomiNet).

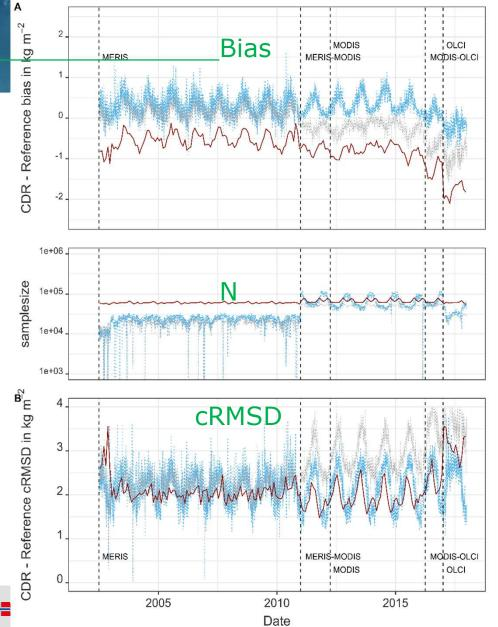






The seeming change in bias in 2011 vanishes when clear-sky data is considered (however, not in 2016)!

We think that this is not caused by changes in number of valid observations and sampling of the spatial structure of the bias but caused by changes in sampling the clear-sky bias through differences in cloud masks.



Reference ERA5 daily

> ERA5 monthly ERA5 10LT clear-sky

ESA UNCLASSIFIED - For Official Use





Water Vapour cci – stratospheric profiles



Stratospheric VRWV - CDR-3

Comparison of CDR-3 with chemistry-climate model simulations nudged to observed meteorology shows very good agreement, especially when **ESA ENVISAT** satellite instruments (2004-2012) are available.

CDR-3 in black

absolute values monthly mean 70-90hPa 20S-20N H₂O [ppmv] anomaly (relative to 2005-2010) 70-90hPa 20S-20N 1.0 R = 0.7160.5 H₂O [ppmv] anomalies -1.01990 1995 2000 2005 2010 2015 Year CCSRNIES-MIROC3.2 r1i1p1 CNRM-CM5-3 r1i1p2 EMAC-L47MA r1i1p2 --- MRI-ESM1r1 r1i1p1 CESM1-CAM4ChemSD r1i1p1 EMAC-L90MA r1i1p1 CNRM-CM5-3 r2i1p2 --- CCMI --- CESM1-WACCMSD_r1i1p1 EMAC-L47MA_r1i1p1 ---- EMAC-L90MA r1i1p2 — CDR-3 CMAM r1i1p1

Hegglin et al, in preparation

ESA UNCLASSIFIED - For Official Use

ESA | 01/01/2016 | Slide 11



Water Vapour cci – profiles in UTLS



MERRA-2

UTLS VRWV - CDR-4

Comparison of CDR-4 (prototype version) with reanalyses from ECMWF and NASA exhibit the large uncertainties in our knowledge of water vapour in the upper troposphere/lower stratosphere region.

70 hPa ≝ 100 hPa 150 hPa เ 200 hPa 🛓 250 hPa 5 300 hPa <u>∗</u>

DR-4

ERA-5

Ye et al, in preparation

ESA UNCLASSIFIED - For Official Use





















original







60 120 180 240 300 360 0

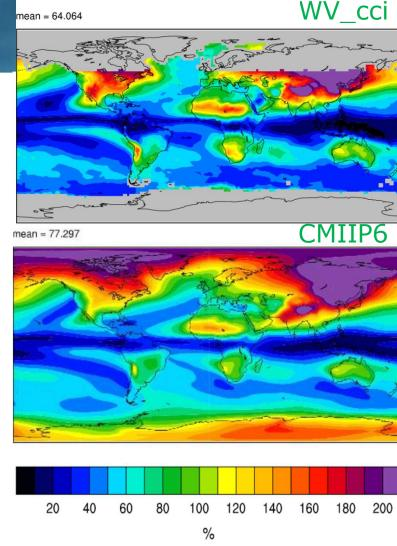






Use case studies - applications

- Analysis of atmospheric rivers using WV_cci and ERA5 data (U. Vigo)
- Analysis of variability and trends in vertically resolved WV_cci data (BIRA)*
- Evaluation of the tropical water vapor of CMIP6 GCMs with TCWV data from WV_cci data (UVSQ)*
- Analysis of variability, trends and compliance with theoretical expectation (DWD)
- Utilisation within CMUG by A. Lauer (DLR)
 - Implementation in ESMValTool v2.3
 - Example results on right relative mean seasonal amplitude (preliminary!)
- Data not officially released yet. Nonetheless, scientists already expressed interest.



ESA | 01/01/2016 | Slide 13

ESA UNCLASSIFIED - For Official Use





















Use case – trends and variability in stratosphere





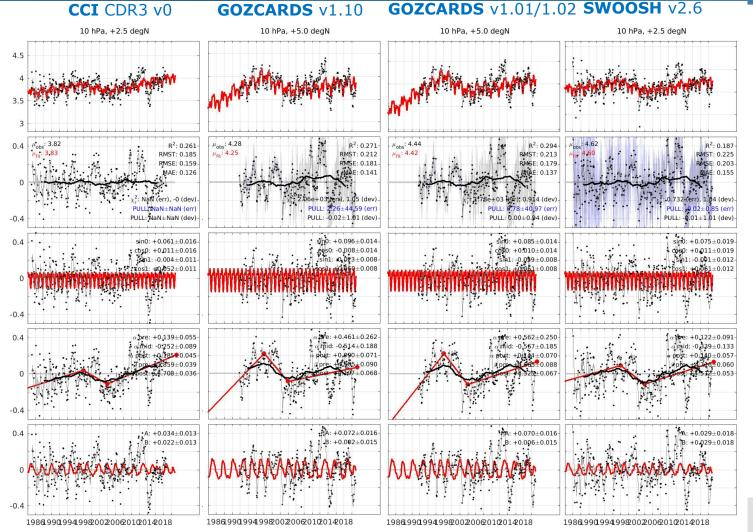


NOISE

ANNUAL

TREND

QBO



Good agreement for all CDRs, except:

- Significant difference in multi-annual mean
- Disagreement in 1998-2003 period (depends on Aura MLS version & data sets included)

CCI includes more sensors → more information compared to other CDRs

ESA | 01/01/2016 | Slide 14

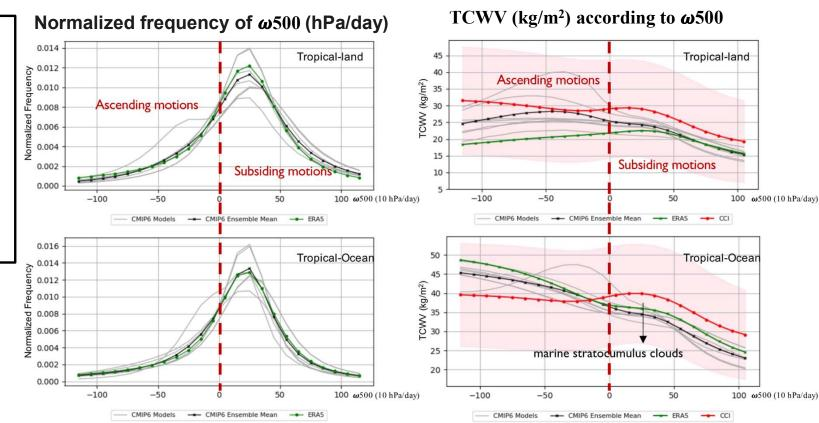


Use case - Evaluation of CMIP6 models (UVSQ - J. He, H. **Brogniez**)



-- TCWV with respect to $\omega 500$ in the Tropical Area (30S ~ 30 N)

- ω 500 is employed as the proxy of the large-scale circulation;
- Convective motion to moist troposphere;
- Subsiding motion to dry troposphere;
- Clear-sky observation over land and all-weather (except heavy precipitation) for all data records are employed for analysis.



ESA UNCLASSIFIED - For Official Use

































WAY FORWARD



- Finalising deliverables for phase 1.
- And writing proposal for CCI+ phase 2.
- Key components of proposed work:
 - Further development of CDR merging algorithms.
 - Extension of input data forward and backward.
 - Addition of high-resolution TCWV product.
 - Further refinement of uncertainty budgets.
 - Inclusion of additional reference datasets for validation (GPS RO and aircraft).
 - Design of new exciting user case studies.



ESA UNCLASSIFIED - For Official Use





List of WV_cci publications



WV_cci project publications

- **Preusker et al.,** Retrieval of daytime total column water vapour from OLCI measurements over land surfaces; Remote Sensing, 13, 932, https://doi.org/10.3390/rs13050932, 2021.
- **Eiras-Barca et al.,** Analysis of the main sources associated with moisture transport events with the new ESA CCI CDR v2 Water Vapour Initiative Data, submitted.
- **He et al.,** CMIP6 analysis, to be submitted (coming soon)
- **Trent et al.,** Overview and evaluation of RAL IMS tropospheric water vapour and temperature profiles from IASI, GMD, to be submitted (coming November)

WV_cci related papers:

- **Hegglin, M. I., et al.,** Overview and update of the SPARC Data Initiative: comparison of stratospheric composition measurements from satellite limb sounders, Earth Syst. Sci. Data, 13, 1855–1903, https://doi.org/10.5194/essd-13-1855-2021, 2021.
- **Fadnavis et al.,** A rising trend of double tropopauses over South Asia in a warming environment: Implications for moistening of the lower stratosphere. *Int. J. Climatol.*, 1–16, DOI: 10.1002/joc.6677, 2020.
- **Popp et al.,** Consistency of satellite climate data records for Earth system monitoring. *Bull. Amer. Meteor. Soc.*, doi: https://doi.org/10.1175/BAMS-D-19-0127.1, 2020.
- **Dorigo et al.,** Consistent monitoring of global water cycle variability across scales: Where do we stand?, BAMS, https://doi.org/10.1175/BAMSD-19-0316.1, 2021.

ESA UNCLASSIFIED - For Official Use


























List of WV_cci presentations



- IPCC/CMIP6 TriMIPathlon, Reading (2018; Hegglin, oral)
- SPARC GA, Kyoto (2018; Hegglin, poster)
- FORUM, Florence (2018; Hegglin, oral)
- CMUG integration, Exeter (2018; Schröder/Hegglin, oral) and Barcelona (2019; Popp/Hegglin, oral)
- OCTAV-UTLS, Mainz (2018; Hegglin, oral)
- ESA-ATMOS, Salzburg (2018; Popp/Hegglin, oral)
- Colocation, Exeter (2019; Popp/Hegglin, oral) and webinar (2020; Hegglin/Schröder et al; poster)
- S3VT, Frascati (2019; Falk, poster)
- LPS, Milan (2019; Falk, poster)
- 10th Atmospheric Limb WS, Greifswald (2019; Walker, oral)
- 8th GVAP meeting, Madrid (2019; Schröder, oral)
- AI for the water cycle, webinar (2019; Hegglin, oral)
- AGU Fall Meeting, webinar (2019; Falk, two posters)
- ESA GEWEX EO for water cycle science, webinar (2020; Hegglin, Schröder, Falk, three oral presentations)
- Sentinel-3 validation team meeting, webinar (2020; Falk, oral)
- CCI Mid-Term Review meeting, webinar (2020; poster and contribution to atmosphere oral presentation)
- AGU Fall Meeting, webinar (2020; Ye, poster)
- 43rd COSPAR Scientific Assembly, webinar (2020; Walker, oral)
- WV_cci user workshop, webinar (Hegglin, Ye, Schröder, Falk, Eiras-Barca, He, 7 presentations)

ESA UNCLASSIFIED - For Official Use

























