



Introducing spatial variability in the plant functional type characterization of the CCI Medium-Resolution Land Cover map series

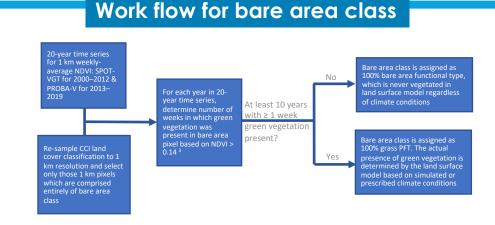
Kandice L. Harper,¹ Céline Lamarche,¹ Pierre Defourny,¹ Andrew Hartley,² Philippe Peylin,³ Catherine Ottlé ³ 1 UCLouvain, Louvain-la-Neuve, Belgium; 2 Met Office, Exeter, UK; 3 LSCE, Gif-sur-Yvette, France

Overview

The CCI medium-resolution land cover (MRLC) product provides 22 LCCS classes of land cover at 300 meter resolution. With global coverage, an annual time step extending from 1992, spatial and temporal consistency, and a quantified accuracy of 71%, the CCI MRLC product is a useful input to land surface and earth system models. Because such models categorize vegetation into a small number of plant functional types (PFTs) that describe life form, leaf type, and phenological type, application of the MRLC product to land surface modeling requires translation of the remote-sensing derived land cover classes into model-appropriate PFTs (and additional functional types, such as bare ground, water, urban area, and snow/ice). That is, for each land cover class, a cross-walking table defines the fractional composition of the pixel in terms of PFTs. Here, we use a quantitative, globally consistent method that makes use of a suite of auxiliary datasets to develop a spatially variable cross-walking table at 300 meter resolution. By combining knowledge of remote sensing products and land surface models, we aim to produce a product that is designed specifically to meet the needs of the modeling community. For example, the updated product identifies, within the bare area class, pixels that have the potential to be vegetated depending on the prescribed or simulated climate conditions.

Landsat-derived 30 m surface water product: 90% frequency threshold to determine presence or absence of water at 30 m Overlay on 300 m pixel to determine percentage of pixel that is inland water Percentage of 300 m pixel that is repercentage Percentage of 300 m pixel that is repercentage of pixel that is inland water Percentage of 300 m pixel that is tree cover, with specific tree PFT assigned by CCI MRLC classification Percentage of 300 m pixel that is grass cover = 100 - inland water

For the vegetated classes, all land area in the 300 meter pixels is 100% vegetated (no bare area fraction) in the refined land cover product, allowing the land surface model to determine the presence or absence of vegetation based on simulated or prescribed climate conditions. In our method, trees & shrubs do not co-exist in a single pixel. **Dataset references**: (1) Pekel et al., High-resolution mapping of global surface water and its long-term changes, Nature 2016. (2) Hansen et al., High-resolution global maps of 21st-century forest cover change, Science 2013.



(3) Cherlet et al., SPOT-VEGETATION contribution to Desert Locust habitat monitoring. In Proceedings of the VEGETATION 2000 Conference, Lake Maggiore, Italy, April 2000.

Spatial variability in PFT fractions within specific land cover classes

Broadleaved

evergreen tree cover, closed to open (>15%)

> 25 50 75 Tree fraction (% of pixel)

Needleleaved evergreen

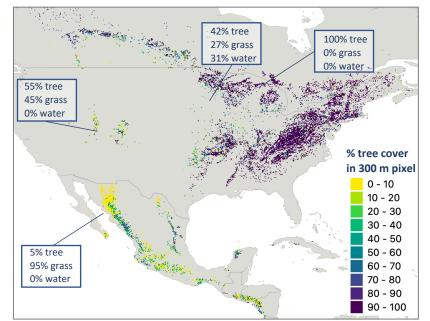
tree cover, closed

25 5t Trec Iraction

to open (>15%)

Broadleaved deciduous tree cover (>15%)

Improved tree, grass, and water cover fractions



The 300 meter pixels shown in color are classified as "broadleaved deciduous tree cover, closed to open (> 15%)" in the CCI MRLC dataset. The color coding indicates the derived tree cover fraction for each pixel based on our updated method. The call-out boxes indicate, for four diverse sample pixels, the percentage of the 300 meter pixel that is assigned as tree, grass, and inland water; that is, these values represent the local 300 meter cross-walking table for assigning PFT fractions to pixels of this land cover class.

Global distributions of tree fractions for 300 m pixels

Broadleaved

tree cover, closed

25 50 True traction /2

Needleleaved

tree cover, closed

to open (>15%)

Alleng 0.02

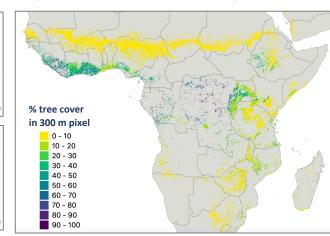
0.0

to open (>15%)

deciduous

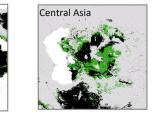
Rainfed cropland

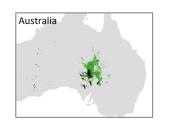
Improved delineation of tree vs. herbaceous cropland



Bare area

Improved distribution of potentially vegetated vs. never vegetated fractions





回泳設回

ñ

The pixels shown in black & green are classified as "bare area" in the CCI MRLC dataset. Based on the updated CWT method, black pixels are assigned as 100% bare area functional type (never vegetated), and green pixels are assigned as 100% grass PFT (vegetation presence determined by land surface model).

Project website http://www.esa-landcover-cci.org