climate change initiative

→ CLIMATE MODELLING USER GROUP

How EO Can Support Climate Modelling

Richard Jones – CMUG Science Lead

also



Coordinating Lead Author AR6 WGI Atlas; Coordinating Author Technical Summary; Lead Author Summary for Policymakers; AR6 WGI-II Handshake team member.

24.10.2022

ESA UNCLASSIFIED - For Official Use

━ ■ ≥ + = :: ■ = ±= = ■ ■ ■ = + = ≥ ≥ ■

European Space Agency





Assessing improvements and errors in model ensembles and related technical infrastructure

Evaluating the quality of observations for constraining climate models and processes studies

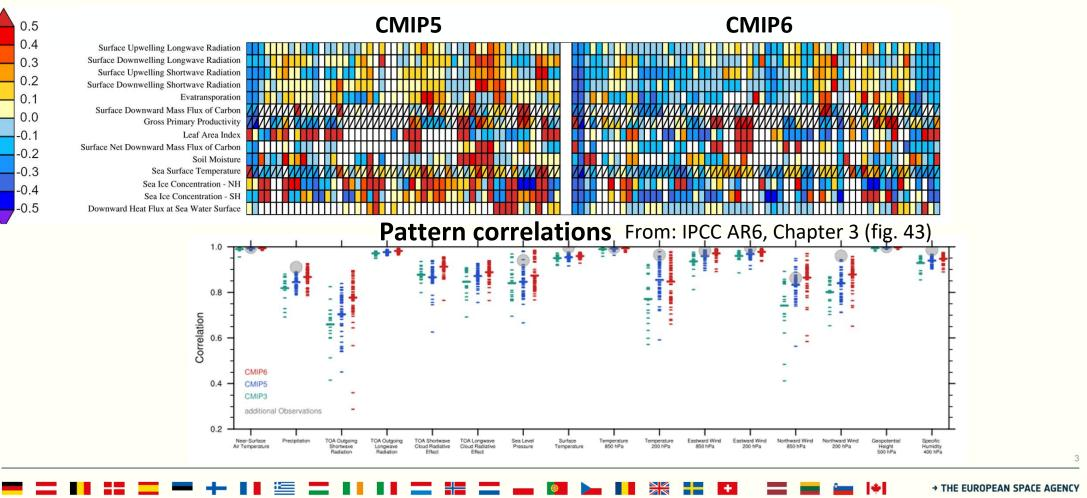
Detailed assessment of drivers of model biases, implications for and demonstration of model improvements

Exploring anthropogenic drivers of climate changes including sensitivity experiments and attribution of climate events and changes

Evaluation of CMIP6 models with ESMValTool



Relative model performance (RMSD) From: IPCC AR6, Chapter 3 (fig. 42)



EO data for evaluating CMIP models using ESMValTool

EO datasets¹ are vital for:

- 1) model development, highlighting areas for improvement future model versions;
- 2) assessment of model skill which informs interpretation of model future projections.

ESMValTool²: a tool for fast and easy evaluation and analysis of Earth system models

- Traceable and reproducible
- Model performance assessment and quality control
- Publicly available, international community effort

E Eart

ES<u>MValT</u>ool

·ees

Earth System Model Evaluation Tool



= **__ 81 55 __ 94 4- 81 55 __ 81 81 __ 55 __ 82 56 __ 81 81** ... **56 56 51 52 55 56 56 141** • THE EU

→ THE EUROPEAN SPACE AGENCY

Obs4MIPs, making EO data easily accessible and deployable for model intercomparison projects

Obs4MIPs (Observations for Model Intercomparison Projects) is a climate model community initiative to encourage widespread uptake of satellite observations for climate model verification and development.

Example CCI products currently included ...

- Aerosol
- GHG (CO2 and Methane)
- SST
- Cloud
- ... more planned from all new CCI (ECV) projects

These data can easily deployed, alongside other Obs4MIPs data, for individual and ensemble model and climate process diagnostic work

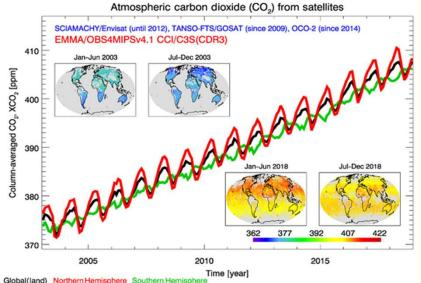
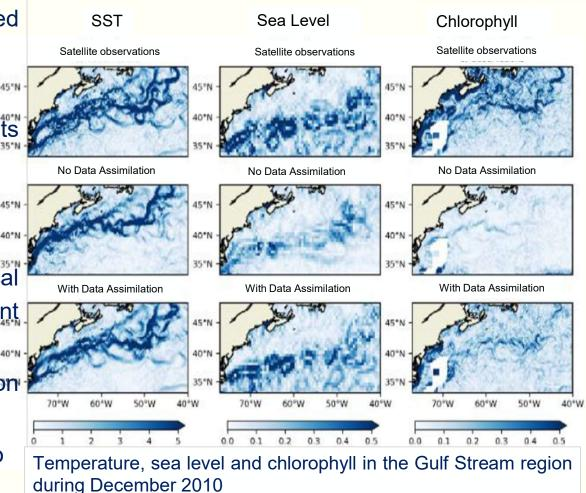


Figure 1: Overview of the XCO2 CCI_GHG data set from obs4MIPs. Shown are the time series over land for three latitude bands (global, black line; N (red) and S (green) Hemispheres green) and global maps (half-year averages at 1° x 1° obtained by gridding the merged Level 2 product). From Reuter et al. (2020).

·ees

Using SST, Sea Level, Sea Ice, Ocean Colour in reanalysis with *in situ* measurements of temperature and salinity

- Physical–biogeochemical ocean model assimilated different combinations of the ESA CCI ECVs The aims of the study were to assess:
- The impact of assimilating the ESA CCI datasets
 on the marine carbon cycle
 and showed
- ESA CCI dataset consistency
- Consistency of physical-biogeochemical relationships in reanalyses assimilating different combinations of data
- strong positive correlation between phytoplankton and net air-sea heat flux
- seasonal variations in carbon-to-chlorophyll ratio



· eesa

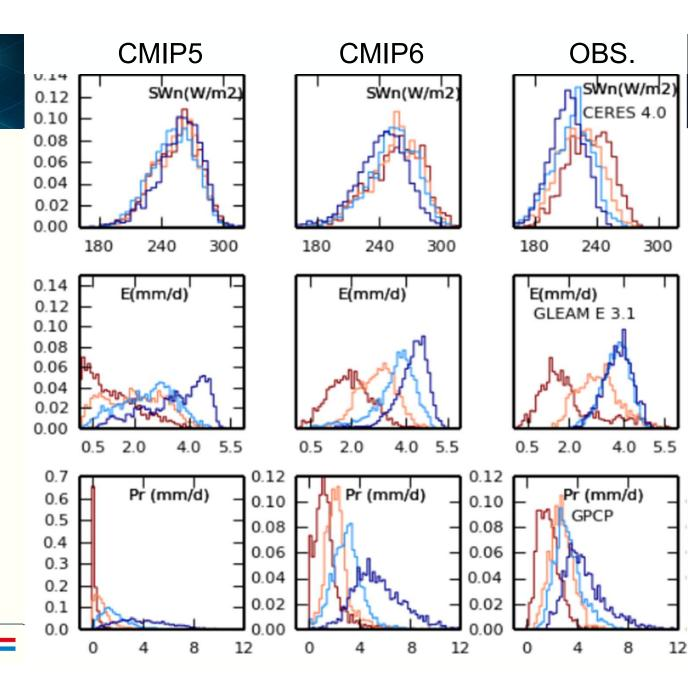
ESA CCI Soil Moisture product demonstrating improvement in a CMIP6 atmosphere-land surface model

The study

Evaluating the evaporation and precipitation responses in CMIP5 and 6 versions of the IPSL land-atmosphere model (IPSL-CM6) for different soil moisture states (from very dry to very wet).

Results

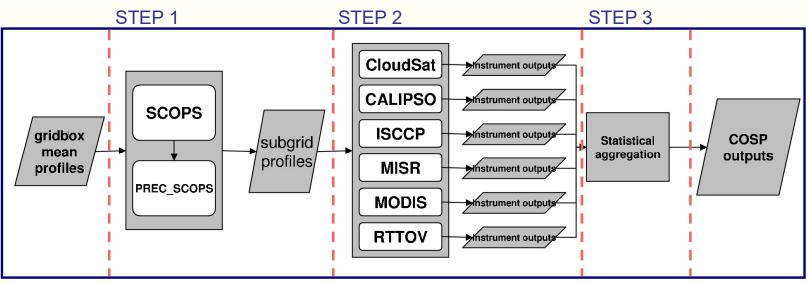
- Significant improvement from CMIP5 to CMIP6
- Progress due to better atmosphere and land surface process modelling



COSP: CFMIP Observation Simulator Package



Used in the CFMIP2 and CMIP5 experiments



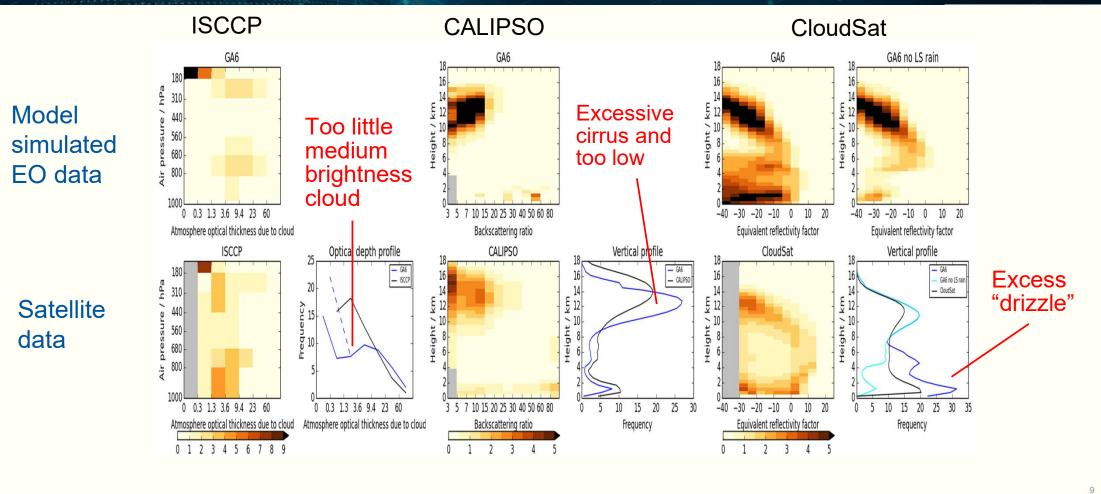
CFMIP web: <u>https://www.earthsystemcog.org/projects/cfmip/</u> User group: <u>http://groups.google.com/group/cosp-user</u> Code: : <u>https://github.com/CFMIP/</u>

· _ ■ ■ ↓ ■ ↓ ■ ↓ ■ 🔚 二 ■ ■ ■ = = 🔚 🛶 🚳 ■ ■ = 👪 🛨 = 🖮 |+|

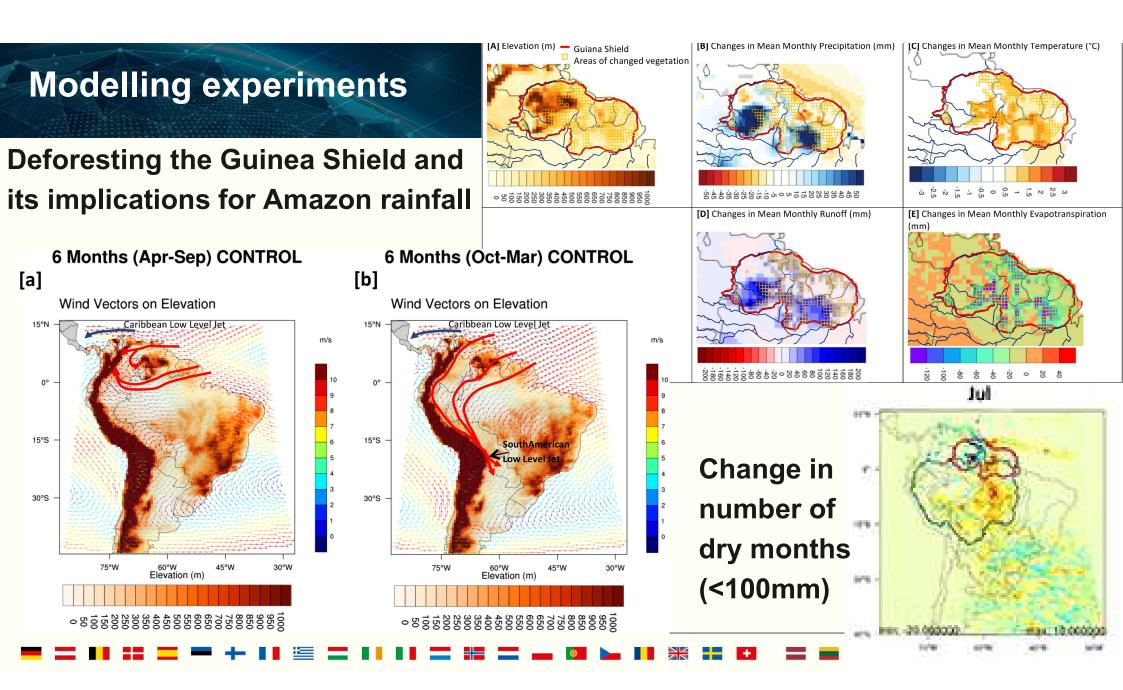
→ THE EUROPEAN SPACE AGENCY

Comparison against satellite data over the tropics





→ THE EUROPEAN SPACE AGENCY



How EO Can Support Climate Modelling



Assessing improvements and errors in model ensembles and related technical infrastructure

Evaluating the quality of observations for constraining climate models and processes studies

Detailed assessment of drivers of model biases, implications for and demonstration of model improvements

Exploring anthropogenic drivers of climate changes including sensitivity experiments and attribution of climate events and changes

💻 💶 📕 🚍 🥅 ┿ 📲 🔚 🔚 🔚 📲 🔚 📲 🚍 🛶 🚳 🛌 📲 🚼 🖬 📰 📾 🔤 🔶 → The European Space