

## End-to-End ECV Uncertainty Budget (E3UB) XCH4 GOSAT-2 SRON Full-Physics (CH4\_GO2\_SRFP)

for the Essential Climate Variable (ECV
Greenhouse Gases (GHG)

Page 1
Version 4.0
18 April 2023

ESA Climate Change Initiative "Plus" (CCI+)

# End-to-End ECV Uncertainty Budget (E3UB) Version 4.0

For the RemoTeC XCH4 GOSAT-2 SRON Full-Physics Product (CH4\_GO2\_SRFP) Version 2.0.2

for the Essential Climate Variable (ECV)

Greenhouse Gases (GHG)

Written by:

GHG-CCI+ project team

Lead author:

**Andrew Gerald Barr** 

(SRON Netherlands Institute for Space Research, Leiden, The Netherlands)

Co-authors:

Tobias Borsdorff, Jochen Landgraf

(SRON Netherlands Institute for Space Research, Leiden, The Netherlands)



ESA Climate Change Initiative "Plus" (CCI+)

### End-to-End ECV Uncertainty Budget (E3UB) XCH4 GOSAT-2 SRON Full-Physics (CH4\_GO2\_SRFP)

for the Essential Climate Variable (ECV) Greenhouse Gases (GHG)

Page 2
Version 4.0
18 April 2023

### **Change log**

Version Nr.	Date	Status	Reason for change
Version 1	27. Oct. 2020	Draft	New document
Version 1.1	4. Jan. 2021	As submitted	- Definition uncertainty ratio - Update format - Remove typos
Version 1.1	4. Feb. 2021	As submitted	- Update after ESA reviews - Remove typos
Version 2.0	04. Nov. 2021	As submitted	- Updated to version 2.0.0
Version 3.0	27. Jan. 2022	As submitted	- Updated doc to version 3.0
Version 4.0	18. Apr. 2023	As submitted	Updated doc to version 4.0     Quality filtering via random forest model prediction



ESA Climate Change Initiative "Plus" (CCI+)

### End-to-End ECV Uncertainty Budget (E3UB) XCH4 GOSAT-2 SRON Full-Physics (CH4\_GO2\_SRFP)

for the Essential Climate Variable (ECV) Greenhouse Gases (GHG)

Page 3	3
Version 4.0	)
18 April 2023	3

### **Table of Contents**

Е	xecutiv	e s	ummary	4
1	Intr	odu	ction	5
	1.1	Pu	rpose of document	5
	1.2	Int	ended audience	5
	1.3	Eri	ror term definitions	5
2	Erro	or so	ources	7
	2.1	Sy	stematic	7
	2.2	Ra	andom	7
3	Me	hoc	dology	8
	3.1	SF	RON SRFP	8
	3.2	TC	COON Validation	8
	3.2.	1	Co-location	9
	3.2.	2	Bias Correction	9
	3.3	Со	omparison to GOSAT SRFP	10
4	Erro	or re	esults	11
	4.1	Ov	verview TCCON statistics	11
	4.2	Ov	verview GOSAT statistics	21
	4.3	Ra	andom error	23
5	Cor	nclu	sions	23
6	Ref	ere	nces	24



### End-to-End ECV Uncertainty Budget (E3UB) XCH4 GOSAT-2 SRON Full-Physics (CH4\_GO2\_SRFP)

for the Essential Climate Variable (E	CV)
Greenhouse Gases (GHG)	

Page 4
Version 4.0
18 April 2023

### **Executive summary**

This report summarizes the performance of the RemoTeC GOSAT-2 SRFP XCH<sub>4</sub> retrieval. In general, we find very good agreement with TCCON and GOSAT data for the two modes (normal and sunglint). The mean bias (global offset) is -0.14 ppb with a single measurement precision of 15.2 ppb. The spatial accuracy (standard deviation site biases) is 4.3 ppb and mean standard deviation of around 14.7 ppb is observed for TCCON stations. Based on comparison with TCCON we scale the retrieved statistical error by a factor 1.80 for land retrievals and 1.55 for ocean retrievals to obtain a representative random error. This corresponds to an uncertainty ratio of 0.80 for land retrievals and 0.78 for ocean retrievals.

.

	Estimates of achieved data quality:  CH4_GO2_SRFP				
Sensor	Algorithm	Single measurement precision (1- sigma) in [ppb]	Mean bias (global offset) [ppb]	Spatial Accuracy: Relative systematic error [ppb]	Uncertainty ratio (scaling)
TANSO-FTS-2 on GOSAT-2	RemoTeC	15.2	-0.14	4.3	0.81

**Table 1**: An overview of the achieved data quality for the XCH<sub>4</sub> SRFP product.



ESA Climate Change Initiative "Plus" (CCI+)

### End-to-End ECV Uncertainty Budget (E3UB) XCH4 GOSAT-2 SRON Full-Physics (CH4\_GO2\_SRFP)

for the Essential Climate Variable (ECV)
Greenhouse Gases (GHG)

Page 5
Version 4.0
18 April 2023

### 1 Introduction

### 1.1 Purpose of document

This E3UB provides an overview of random and systematic errors affecting the SRON SRFP XCH<sub>4</sub> retrieval submitted for the ESA GHG-CCI+ Climate Research Data Package 8. Application of confidence limits to the retrieval is required to translate remotely sensed data presented here into modelled estimations with a known degree of confidence, allowing detection of climate change impacts additional to the natural variability of greenhouse gases. In particular, the GHG-CCI+ User Requirements have placed strict measurement accuracy and precision requirements on the participating GHG retrievals, allowing identification of minute changes in magnitude and sign of XCH<sub>4</sub> concentration change (Buchwitz et al., 2011; 2014).

#### 1.2 Intended audience

This document is intended for users in the modelling community applying the SRFP XCH<sub>4</sub> product for CO<sub>2</sub> inversions, as well as remote sensing experts interested in atmospheric soundings of XCH<sub>4</sub>. In both cases the work presented here will give the user a more thorough understanding of error implicit in this GHG-CCI+ product.

#### 1.3 Error term definitions

Error terms used in this report are defined to maintain consistency with other CCI+ user group error terms recommended at the 2014 CCI co-location meeting. Following the descriptions of Wagner et al. (2012):

Error Difference between measured values and reality (residual of a

measurement's accuracy).

Uncertainty Degree of confidence in the range of a measured value's truth (standard

deviation).

Absolute accuracy Proximity of remotely sensed measurement to in-situ measurement,

assuming the in-situ measurement is able to provide a best estimate of observed quantity. Absolute accuracy reflects the best effort of the remote sensing system at reproducing the real-world value by incorporating all random and systematic errors affecting the retrieval.



ESA Climate Change Initiative "Plus" (CCI+)

### End-to-End ECV Uncertainty Budget (E3UB) XCH4 GOSAT-2 SRON Full-Physics (CH4\_GO2\_SRFP)

for the Essential Climate Variable (ECV) Greenhouse Gases (GHG)

Page 6
Version 4.0
18 April 2023

Relative accuracy Ratio between the instrument's calibration standard (the best possible

measurement the instrument is able to make) against the instrument

characteristics at the time of measurement.

Precision Repeatability of a measurement.



ESA Climate Change Initiative "Plus" (CCI+)

### End-to-End ECV Uncertainty Budget (E3UB) XCH4 GOSAT-2 SRON Full-Physics (CH4\_GO2\_SRFP)

for the Essential Climate Variable (ECV)
Greenhouse Gases (GHG)

Page 7
Version 4.0
18 April 2023

### 2 Error sources

The majority of error is added to measurements from sources grouped into two themes – scattering of radiation into and out of the sensed light path by poorly quantified aerosol loading, cloud, surface reflectivity and meteorological parameters (temperature, pressure and humidity); and instrumental uncertainties (cross section and solar model inaccuracy, system noise and measurement resolution of instrument components) (Connor et al., 2008, Boesch et al., 2011). In addition to single measurement error, issues of correlation lengths are introduced when the retrievals are used for subsequent generation of level 3 products (Buchwitz et al., 2014; Chevalier et al., 2014). The aforementioned errors can be further grouped into systematic – those which remain stable across measurement series; and random error components – noise in the system induced by unexpected and / or unaccounted for stimuli.

### 2.1 Systematic

Systematic retrieval errors include algorithmic effects such as inaccuracy in the solar and radiative transfer models, which will not change with the duration of the satellite's sensing. The same applies to restrictions in instrument calibration accuracy, for instance modelling of the instrument line shape, which remains fixed following launch (although is modifiable when enough information on ILS degradation is built up). Viewing geometry also affects retrievals in a regular fashion by modifying the light path of sensed radiation as a function of the instrument and Sun's position, however interplay between increased path lengths and random error components such as aerosol optical depth add complications to issue of measurement geometry. A-priori error added to XCO<sub>2</sub> and XCH<sub>4</sub> measurements occurs when the retrieval ingests inaccurate input data from models and databases of surface reflectivity, surface pressure, vertical pressure grids, humidity profiles and a-priori CO<sub>2</sub> and CH<sub>4</sub> profiles.

### 2.2 Random

Random errors are introduced to observations at the sensing stage of a measurement by detector noise, although to a certain extent this error parameter can be estimated as a function of detector component signal to noise ratios during instrument calibration. Far more significantly, atmospheric parameters are able to have major effects on sounding measurements by scattering light in and out of the sensed column. Errors due to unknown aerosol parameters are particularly pronounced where the scattering and absorption effects of suspended particulate matter are poorly modelled, as they inevitably will be when accounting for a tiny subset of all aerosol sizes, morphology and composition. Scattering due to high, optically thin clouds that are not screened from observation record present similar problems.



ESA Climate Change Initiative "Plus" (CCI+)

### End-to-End ECV Uncertainty Budget (E3UB) XCH4 GOSAT-2 SRON Full-Physics (CH4\_GO2\_SRFP)

for the Essential Climate Variable (ECV)
Greenhouse Gases (GHG)

Page 8
Version 4.0
18 April 2023

### 3 Methodology

#### 3.1 SRON SRFP

The CH4\_GO2\_SRFP product is retrieved from GOSAT-2 TANSO-FTS SWIR spectra using the RemoTeC algorithm that has been jointly developed at SRON and KIT (Butz et al., 2009; Butz et al., 2010; Butz et al., 2011; Schepers et al., 2012). The algorithm retrieves simultaneously XCH<sub>4</sub> and XCO<sub>2</sub>. For the retrieval, we analyze four spectral regions: the 0.77  $\mu$ m oxygen band, two CO<sub>2</sub> bands at 1.61 and 2.06  $\mu$ m, as well as a CH<sub>4</sub> band at 1.64  $\mu$ m. Within the retrieval procedure the sub-columns of CO<sub>2</sub> and CH<sub>4</sub> in different altitude layers are being retrieved. To obtain the column averaged dry air mixing ratios XCO<sub>2</sub> and XCH<sub>4</sub> the sub-columns are summed up to get the total column which is divided by the dry-air columns obtained from ECMWF model data in combination with a surface elevation data base.

The retrieved XCH<sub>4</sub> has been validated with ground based TCCON measurements. To further improve accuracy a bias correction has been developed based on TCCON comparisons. We use the GGG2020 release of the TCCON data (Wunch et al., 2015, Laughner et al. 2021). More details on the technical aspects of the retrievals can be found in the ATBD GO2-SRFP document (Barr et al. 2023).

#### 3.2 TCOON Validation

The Total Carbon Column Observing Network (TCCON) is a global network of Fourier transform spectrometers built for the purpose of validating space-borne measurements of XCO<sub>2</sub> and XCH<sub>4</sub> (Wunch et al., 2015). TCCON observes these gases with a precision on mole fractions of ~0.15% and ~0.2% for CO<sub>2</sub> and CH<sub>4</sub> respectively (Toon et al., 2009). Although providing highly accurate measurements, the sparseness of the TCCON sites presents a challenge for validation; offering precise GHG measurements for only a limited range of geographic and meteorological conditions.

Additional considerations should be made when validating with TCCON data for differing sensitivity of instruments between TCCON and the satellite instrument, reflected in a-priori information used for each retrieval. Removing the influence of the retrieval a-priori, and replacing with the TCCON a-priori allows for a fairer comparison between the two datasets, although slight differences in retrieval methodologies prevent a 1:1 comparison. Users of GHG-CCI+ data (particularly in the modelling community) should note that the published CCI+ products are not corrected with TCCON a-priori information (due to a-priori differences between sites), and so will find slightly worse correlations between satellite retrieved GHGs and TCCON values in their own comparisons.

TCCON data used for error assessments come from the GGG2020 collection (available from https://tccondata.org/).



ESA Climate Change Initiative "Plus" (CCI+)

### End-to-End ECV Uncertainty Budget (E3UB) XCH4 GOSAT-2 SRON Full-Physics (CH4\_GO2\_SRFP)

for the Essential Climate Variable (ECV)
Greenhouse Gases (GHG)

Page 9	J	је	9
Version 4.0		4	.0
18 April 2023	C	02	23

#### 3.2.1 Co-location

To assess the quality of SRFP retrieval XCH<sub>4</sub> observations against rigorously validated ground based TCCON values, SRFP soundings are matched to TCCON observations spatially and temporally. The process of matching these two data sources is referred to as co-location. Below we detail the SRON co-location techniques, whose methodology has a bearing on subsequent error statistics.

#### **Spatial**

We follow a straightforward approach by using a box  $\pm 2.5^{\circ}$  in latitude and longitude around every TCCON station.

#### **Temporal**

Matching SRFP soundings with TCCON sites for time is a comparatively simple operation, selecting only those TCCON values whose observation time falls within ±2 hours of each GOSAT-2 sounding time. The average is taken of all TCCON points fitting the above criteria for each SRFP sounding to provide the TCCON value against which to compare.

#### 3.2.2 Bias Correction

From comparison with TCCON it was found that the error in XCH<sub>4</sub> correlates with the retrieved albedo  $\alpha$  at 1.6  $\mu$ m in band 2. Based on this correlation the following bias correction has been developed for XCH<sub>4</sub>:

$$XCH4_{corr} = XCH4 * (a + b * \alpha)$$
 (1)

Where we use here a = 0.9913, b = 0.03197 for retrievals over land.

For retrievals over ocean, GOSAT-2 measures in sun-glint mode. Sun-glint mode takes advantage of specific viewing angle where the radiance of back-scattered sunlight is higher due to reflection from waves. This amplifies the albedo, allowing retrievals over ocean to be carried out, where the albedo is generally too low to retrieve accurate concentrations. We find that the error in  $XCH_4$  correlates with the bias better for the retrieved ratio of  $O_2$ . As such we apply a similar bias correction as in equation 1 but with the  $O_2$  ratio, r:

$$XCH4_{corr} = XCH4 * (a + b * r)$$
 (2)

Where we take a = 1.46506 and b = -0.47338.



ESA Climate Change Initiative "Plus" (CCI+)

### End-to-End ECV Uncertainty Budget (E3UB) XCH4 GOSAT-2 SRON Full-Physics (CH4\_GO2\_SRFP)

for the Essential Climate Variable (ECV)
Greenhouse Gases (GHG)

Page 10
Version 4.0
18 April 2023

### 3.3 Comparison to GOSAT SRFP

The GOSAT SRPR retrieval (CH4\_GOS\_SRFP product) has been extensively validated and offers an excellent opportunity for comparison. We split the GOSAT-2 observations into land (ocean) and non-glint (land) sets and compare them separately. As both satellites observe at similar overpass times, we will co-locate the GOSAT and GOSAT-2 footprints spatially by classing them into 2°x2° boxes and temporally by matching the overpasses by day. All groupings are then averaged to create daily averaged 2°x2° values. Any GOSAT-2 grouping that does not have a corresponding match for GOSAT is discarded.



### End-to-End ECV Uncertainty Budget (E3UB) XCH4 GOSAT-2 SRON Full-Physics (CH4\_GO2\_SRFP)

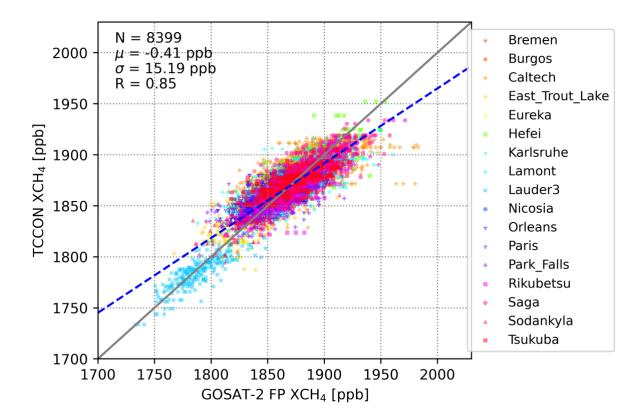
for the Essential Climate Variable (ECV)
Greenhouse Gases (GHG)

Page 11
Version 4.0
18 April 2023

### 4 Error results

In this section we report on the comparison of the GOSAT-2 SRFP XCH4 data versus colocated GOSAT and TCCON measurements as well as correlations of the bias between GOSAT-2 and TCCON with important retrieval and/or atmospheric parameters.

#### 4.1 Overview TCCON statistics



**Figure 4.1:** Validation of land single soundings of XCH<sub>4</sub> with co-located TCCON measurements at all TCCON sites for the period Feb 2019 to end Dec 2021. Numbers in the figures:  $\mu$  = bias, i.e., average of the difference;  $\sigma$  = single measurement precision, i.e., standard deviation of the difference; N = number of co-locations; R the correlation coefficient. Stations that are along the coast and also sensitive to glint mode (ocean) measurements are indicated as circles. Those that have high latitudes in the northern and southern hemispheres are upward triangles and crosses, respectively. Stations in Asia, North America and Europe are indicated by squares, pluses and downward triangles respectively. Error bars are not shown due to the large number of data points, however they are of a similar order to those shown in Figure 4.2.

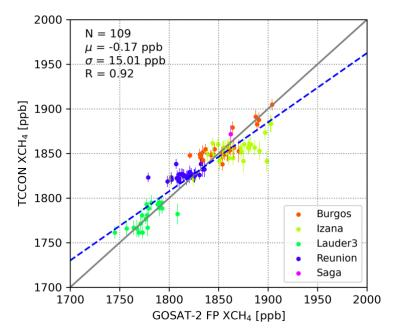


### End-to-End ECV Uncertainty Budget (E3UB) XCH4 GOSAT-2 SRON Full-Physics (CH4\_GO2\_SRFP)

for the Essential Climate Variable (ECV)
Greenhouse Gases (GHG)

Page 12
Version 4.0
18 April 2023

Figures 4.1 and 4.2 show a strong correlation of the retrieved (bias-corrected) XCH<sub>4</sub> with the TCCON XCH<sub>4</sub> ( $r \sim 0.81$  for land and 0.92 for ocean retrievals). This gives us confidence that our bias correction based on the retrieved albedo works correctly and takes out most of the bias.



**Figure 4.2** Validation of ocean single soundings of XCH<sub>4</sub> with co-located TCCON measurements at all TCCON sites for the period Feb 2019 to end Dec 2021. Numbers in the figures:  $\mu$  = bias, i.e., average of the difference;  $\sigma$  = single measurement precision, i.e., standard deviation of the difference; N = number of co-locations; R the correlation coefficient. Error bars are shown on XCH<sub>4</sub> for GOSAT-2 as the relative error for XCH<sub>4</sub> from TCCON is negligible.

Tables 4.1 and 4.2 show in detail for each station the remaining bias and standard deviation for the co-located GOSAT-2 soundings. The time-series for the sites are shown in Figure 4.3. Daily averages of XCH<sub>4</sub> are provided for TCCON as the variation throughout the course of one day are minimal at TCCON stations, whereas all collocated GOSAT-2 measurements are provided.

The spatial accuracy (standard deviation site biases) of land measurements is 4.3 ppb. The station with the largest remaining bias is Ny Alesund with a bias after bias correction of -20.6



ESA Climate Change Initiative "Plus" (CCI+)

### **End-to-End ECV Uncertainty Budget** (E3UB) XCH4 GOSAT-2 SRON Full-Physics (CH4\_GO2\_SRFP)

for the Essential Climate Variable (ECV) **Greenhouse Gases (GHG)** 

Page 13
Version 4.0
18 April 2023

ppb. This station has only 3 colocations therefore the statistics for this station are not reliable and we exclude this station from the analysis.

There is a large difference between the single measurement precision and the mean standard deviation presented in Table 4.3 of 2 ppb. Two TCCON stations show an obviously much higher standard deviation than the others - Garmisch and Xianghe - with standard deviations above 1 % of the average XCH<sub>4</sub> value (18 ppb). The single measurement precision quoted in Table 4.3 is therefore skewed towards these stations. Xianghe is located on the edge of Beijing and thus measurements may be affected by emissions from the city, reflected in the large variance of the TCCON timeseries for this station (Figure 4.3). Garmisch is situated in a mountainous region and consequently large variations in the surface elevation may cause difficulty for the RemoTeC algorithm to accurately retrieve XCH<sub>4</sub> as in other areas. Therefore the statistics of these stations may not be representative of the global dataset.

Two other TCCON stations show a larger scatter in XCH<sub>4</sub> compared to the other stations – Caltech and Edwards. These two stations are both situated in Los Angeles and thus are essentially sensitive to the same XCH<sub>4</sub>. They also have the largest number of colocations than any other stations, and combined contribute to a third of the collocated data, hence these two stations heavily influence the validation results. If we exclude Edwards from the calculation of the single measurement precision then we achieve a value of only 15.9 ppb. If we further exclude Xianghe and Garmisch from the calculation this drops to 15.2 ppb. We quote this value in the summary in Table 4.1 as being a more representative estimate of the precision of the SRFP XCH4 product, being somewhere in between the mean standard deviation and that calculated taking all stations in Table 4.2, and more in line with the precision of glint measurements (Table 4.3).

Table 4.2: Overview of the SRFP/RemoTeC XCH4 validation with TCCON (after bias correction) for land retrievals.

TCCON site [Land mode]	Number of co- locations [-]	Mean difference [ppb]	Standard deviation of difference [ppb]
Bremen	132	-3.84	15.62
Burgos	129	0.54	12.07
Caltech	2390	-6.20	16.64



ESA Climate Change Initiative "Plus" (CCI+)

### End-to-End ECV Uncertainty Budget (E3UB) XCH4 GOSAT-2 SRON Full-Physics (CH4\_GO2\_SRFP)

for the Essential Climate Variable (ECV)
Greenhouse Gases (GHG)

			T
East_Trout_Lake	453	0.94	15.72
Edwards	2887	6.29	17.23
Eureka	31	4.83	14.14
Garmisch	360	7.80	20.28
Hefei	144	-2.11	15.56
Karlsruhe	366	-7.16	12.93
Lamont	1438	-0.39	14.52
Lauder	244	1.67	11.55
Nicosia	296	-1.28	11.24
Ny_Alesund	3	-20.55	16.89
Orleans	335	-5.10	13.06
Paris	446	-6.69	13.71
Park_Falls	568	3.09	14.85
Rikubetsu	241	6.09	13.80
Saga	653	0.45	13.31
Sodankyla	207	-2.53	14.69
Tsukuba	326	-1.42	13.41
Xianghe	825	-2.98	19.23
All observations	12471	-0.14	16.62

**Table 4.2**: Overview of the SRPR/RemoTeC XCH<sub>4</sub> validation with TCCON (after bias correction) for ocean retrievals.

TCCON site [Glint mode]	Number of co- locations [-]	Mean difference [ppb]	Standard deviation of difference [ppb]
Burgos	26	-2.00	11.36
Izana	32	11.29	16.66



ESA Climate Change Initiative "Plus" (CCI+)

### End-to-End ECV Uncertainty Budget (E3UB) XCH4 GOSAT-2 SRON Full-Physics (CH4\_GO2\_SRFP)

for the Essential Climate Variable (ECV) Greenhouse Gases (GHG)

Page 15
Version 4.0
18 April 2023

Lauder	22	-1.52	9.53
Reunion	28	-10.19	10.49
Saga	1	-9.45	15.01
All observations	109	-0.17	12.01

**Table 4.3:** Overview of the GOSAT-2 XCH<sub>4</sub> products vs TCCON co-located measurements. The mean bias  $\mu$  and single measurement precision  $\sigma$  are calculated by taking the mean and standard deviation of the differences of all GOSAT-2 and TCCON pairs. The mean of the site means  $\bar{\mu}$  and the spatial accuracy  $\sigma_{\bar{\mu}}$  are calculated by taking the mean and standard deviation of the site means. The mean standard deviation  $\bar{\sigma}$  and and standard deviation of the standard deviations  $\sigma_{\bar{\sigma}}$  are calculated by taking the mean and the standard deviation of the site standard deviations.

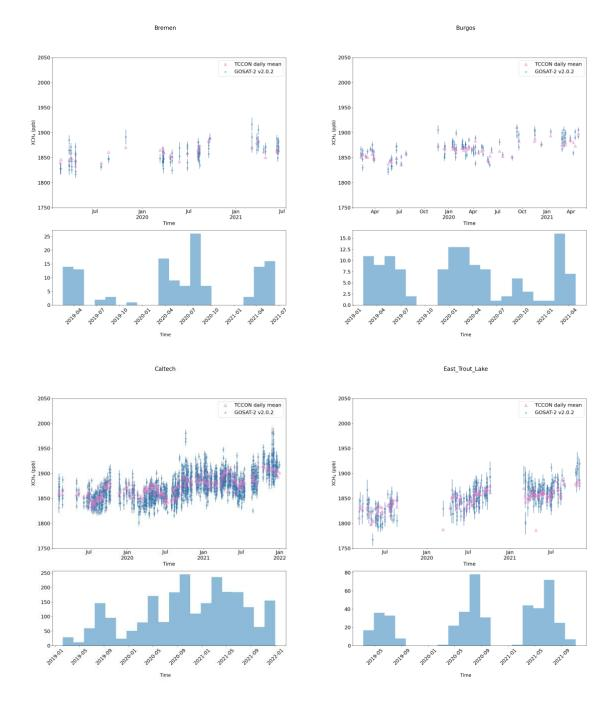
	Full Physics					
Variable	N	μ (ppb)	σ (ppb)	$\overline{\mu} \pm \sigma_{\overline{\mu}}$ (ppb)	$\bar{\sigma} \pm \sigma_{\bar{\sigma}}$ (ppb)	R
GOSAT2 Land	12471	-0.14	16.62	-0.40 ± 4.30	14.68 ± 2.29	0.81
GOSAT-2 Ocean	109	-0.17	15.01	-2.38 ± 7.73	12.01 ± 2.76	0.92



### End-to-End ECV Uncertainty Budget (E3UB) XCH4 GOSAT-2 SRON Full-Physics (CH4\_GO2\_SRFP)

for the Essential Climate Variable (ECV) Greenhouse Gases (GHG)

Page 16
Version 4.0



**Figure 4.3** Comparison of land single soundings of XCH<sub>4</sub> from the full physics retrieval (blue circles) with co-located TCCON (pink triangles) measurements at all TCCON sites for the period Feb 2019 to Dec 2021. Histograms are also given for each station indicating the number of GOSAT-2 retrievals present throughout the time series.

### ghg cci

GHG-CCI+ project

ESA Climate Change Initiative "Plus" (CCI+)

### End-to-End ECV Uncertainty Budget (E3UB) XCH4 GOSAT-2 SRON Full-Physics (CH4\_GO2\_SRFP)

for the Essential Climate Variable (ECV) Greenhouse Gases (GHG) Page 17

Version 4.0



Figure 4.3 cont.



ESA Climate Change Initiative "Plus" (CCI+)

### End-to-End ECV Uncertainty Budget (E3UB) XCH4 GOSAT-2 SRON Full-Physics (CH4\_GO2\_SRFP)

for the Essential Climate Variable (ECV) Greenhouse Gases (GHG) Page 18

Version 4.0



Figure 4.3 cont.



ESA Climate Change Initiative "Plus" (CCI+)

### End-to-End ECV Uncertainty Budget (E3UB) XCH4 GOSAT-2 SRON Full-Physics (CH4\_GO2\_SRFP)

for the Essential Climate Variable (ECV) Greenhouse Gases (GHG) Page 19

Version 4.0

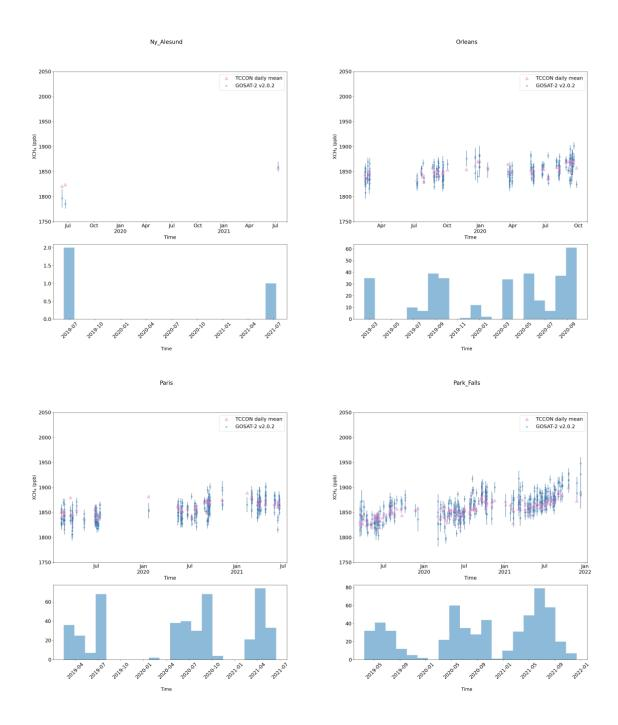


Figure 4.3 cont.



ESA Climate Change Initiative "Plus" (CCI+)

### End-to-End ECV Uncertainty Budget (E3UB) XCH4 GOSAT-2 SRON Full-Physics (CH4\_GO2\_SRFP)

for the Essential Climate Variable (ECV) Greenhouse Gases (GHG) Page 20

Version 4.0



Figure 4.3 cont.



### End-to-End ECV Uncertainty Budget (E3UB) XCH4 GOSAT-2 SRON Full-Physics (CH4\_GO2\_SRFP)

for the Essential Climate Variable (ECV)
Greenhouse Gases (GHG)

	Page 21
	Version 4.0
1	8 April 2023

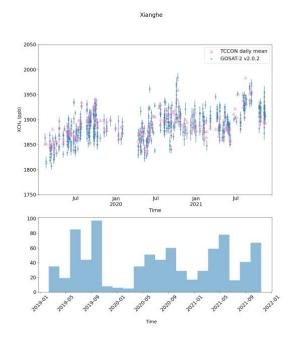


Figure 4.3 cont.

#### 4.2 Overview GOSAT statistics

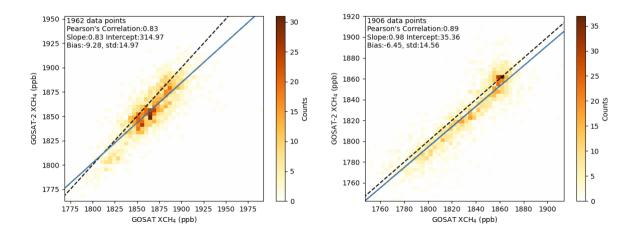
Figure 4.4 shows a comparison of GOSAT-2 and GOSAT XCH<sub>4</sub> for the bias corrected product. Table 4.4 shows a summary of the corresponding statistics. The bias-correction of the observations has been performed with TCCON data as described in section 3.2.2. Overall the products compare well with relatively small biases, high correlations and standard deviations smaller than those found in the comparison with TCCON.



### End-to-End ECV Uncertainty Budget (E3UB) XCH4 GOSAT-2 SRON Full-Physics (CH4\_GO2\_SRFP)

for the Essential Climate Variable (ECV)
Greenhouse Gases (GHG)

Page 22
Version 4.0
18 April 2023



**Figure 4.4:** Comparison of land (left) and ocean (right) single soundings of XCH<sub>4</sub> with colocated GOSAT and GOSAT-2 measurements for the period Feb2019 - Dec 2021.

**Table 4.4.** Summary of the comparison of full physics GOSAT vs GOSAT-2 for daily 2°x2° mean concentrations. Period covered is Feb 2019 to Dec 2021.

Land	N	R	μ (ppb)	σ (ppb)	Ocean	N	R	μ (ppb)	σ (ppb)
	1962	0.83	-9.3	15.0		2906	0.89	-6.5	14.56



ESA Climate Change Initiative "Plus" (CCI+)

### End-to-End ECV Uncertainty Budget (E3UB) XCH4 GOSAT-2 SRON Full-Physics (CH4\_GO2\_SRFP)

for the Essential Climate Variable (ECV)
Greenhouse Gases (GHG)

Page 23
Version 4.0
18 April 2023

### 4.3 Random error

The error that comes out of the RemoTeC retrieval is just a purely statistical error on the radiance that has been propagated through the entire retrieval chain.

In order to more accurately estimate the actual random error on the GOSAT-2 sounding, we applied the following procedure to obtain a scaling factor to scale our statistical error. We take the absolute difference of every co-located sounding and divide it by the retrieved statistical error corresponding to that sounding. We then average these values to obtain the average scaling factor by which to scale the retrieved statistical error to obtain a more correct estimate of the random error.

Based on the analysis, we obtain the following scaling factors for the SRFP XCH4 product, 1.8 for land retrievals and 1.55 for ocean retrievals. Subsequently, we calculate the uncertainty ratio which is defined as the ratio of the mean value of the reported uncertainty and the standard deviation of the difference to TCCON. We obtain uncertainty ratios of 0.80 for land retrievals and 0.78 for ocean retrievals.

The uncertainties in the product are already scaled and represented by the parameter "xch4\_uncertainty". The unscaled values are added under the parameter name "raw\_xch4\_err".

### 5 Conclusions

This report summarizes the performance of the RemoTeC GOSAT-2 SRFP XCH4 retrieval. In general, we find very good agreement with GOSAT and TCCON data. All comparisons show a high degree of correlation and show biases and standard deviations of that are very similar to the GOSAT SRFP product. The standard deviation of the GOSAT-2 product presented here has improved compared to the SRFP XCH<sub>4</sub> product from C3S v2.0.0 by 1 ppb.

The spatial accuracy (standard deviation site biases) is 4.3 ppb and a single measurement precision of around 15.2 ppb is observed.



ESA Climate Change Initiative "Plus" (CCI+)

### End-to-End ECV Uncertainty Budget (E3UB) XCH4 GOSAT-2 SRON Full-Physics (CH4\_GO2\_SRFP)

for the Essential Climate Variable (ECV)
Greenhouse Gases (GHG)

Page 24	
Version 4.0	
18 April 2023	

### 6 References

/Barr et al. 2023/ A.G Barr and the GHG-CCI group at SRON: ESA Climate Change Initiative "Plus" (CCI+) ATBD (ATBDv4) for the RemoTeC CH4 GOSAT-2 Data Product CH4\_GO2\_SRFP v2.0.2 for the Essential Climate Variable (ECV) Greenhouse Gases (GHG), ESA GHG CCI+, 2023.

/Buchwitz et al., 2013/ Buchwitz, M., M. Reuter, O. Schneising, H. Boesch, S. Guerlet, B. Dils, I. Aben, R. Armante, P. Bergamaschi, T. Blumenstock, H. Bovensmann, D. Brunner, B. Buchmann, J. P. Burrows, A. Butz, A. Chédin, F. Chevallier, C. D. Crevoisier, N. M. Deutscher, C. Frankenberg, F. Hase, O. P. Hasekamp, J. Heymann, T. Kaminski, A. Laeng, G. Lichtenberg, M. De Mazière, S. Noël, J. Notholt, J. Orphal, C. Popp, R. Parker, M. Scholze, R. Sussmann, G. P. Stiller, T. Warneke, C. Zehner, A. Bril, D. Crisp, D. W. T. Griffith, A. Kuze, C. O'Dell, S. Oshchepkov, V. Sherlock, H. Suto, P. Wennberg, D. Wunch, T. Yokota, Y. Yoshida, The Greenhouse Gas Climate Change Initiative (GHG-CCI): comparison and quality assessment of near-surface-sensitive satellite-derived CO2 and CH4 global data sets. Remote Sensing of Environment, doi:10.1016/j.rse.2013.04.024, press (http://authors.elsevier.com/sd/article/S0034425713003520), 2013.

**/Butz et al., 2011/** Butz, A., et al.: Toward accurate CO2 and CH4 observations from GOSAT Geophys. Res. Lett., 38(L14812), doi:10.1029/2011GL047888, 2011

/Butz et al., 2009/ Butz, A., O. P. Hasekamp, C. Frankenberg, and I. Aben: Retrievals of atmospheric CO2 from simulated space-borne measurements of backscattered near-infrared sunlight: accounting for aerosol effects Appl. Opt.,48(18), 3322–3322–, 2009

/Butz et al., 2010/ Butz, A., O. P. Hasekamp, C. Frankenberg, J. Vidot, and I. Aben, CH4 retrievals from spacebased solar backscatter measurements: performance evaluation against simulated aerosol and cirrus loaded scenes, J. Geophys. Res., 115, D24302, doi:10.1029/2010JD014514, 2010

**/CECR2017/** R. Detmers, Comprehensive Error Characterisation Report: SRON full-physics retrieval algorithm for XCH4 (SRFP-XCH4) for the Essential Climate Variable (ECV) Greenhouse Gases (GHG) 2017.

/C3SPQAR2019/ L. Wu, Product Quality Assessment Report (PQAR) – ANNEX B for products CO2\_GOS\_SRFP (v2.3.8, 2009-2018) & CH4\_GOS\_SRFP (v2.3.8, 2009-2018) C3S\_312a\_Lot6\_IUP-UB – Greenhouse Gases, 2019.

/Chevalier et al., 2014/ Chevalier, F., Palmer, P.I., Feng, L., Boesch, H., O'Dell, C.W., Bousquet, P., Towards robust and consistent regional CO2 flux estimates from in situ and space-borne measurements of atmospheric CO2, Geophys. Res. Lett., 41, 1065-1070, DOI:10.1002/2013GL058772, 2014



ESA Climate Change Initiative "Plus" (CCI+)

### End-to-End ECV Uncertainty Budget (E3UB) XCH4 GOSAT-2 SRON Full-Physics (CH4\_GO2\_SRFP)

for the Essential Climate Variable (ECV)
Greenhouse Gases (GHG)

Page 25
Version 4.0
18 April 2023

/Laughner et al., 2021/: Laughner, J., Andrews, A., Roche, S., Kiel, M., and Toon, G.\_ginput v1.0.10: GGG2020 prior profile software (Version 1.0.10), https://doi.org/10.22002/D1.1944, 2021.

/Schepers et al., 2012/ Schepers, D., S. Guerlet, A. Butz, J. Landgraf, C. Frankenberg, O. Hasekamp, J.-F. Blavier, N. M. Deutscher, D. W. T. Griffith, F. Hase, E. Kyro, I. Morino, V. Sherlock, R. Sussmann, I. Aben, Methane retrievals from Greenhouse Gases Observing Satellite (GOSAT) shortwave infrared measurements: Performance comparison of proxy and physics retrieval algorithms, J. Geophys. Res., 117, D10307, doi:10.1029/2012JD017549, 2012.

/Toon et al., 2009/ Toon, G., Blavier, J.F., Washenfelder, R., Wunch, D., Keppel-Aleks, G., Wennberg, P., Connor, B., Sherlock, V., Griffith, D., Deutscher, N., and Notholt, J, Total Carbon Observing Network (TCCON), Optica, JMA3, https://doi.org/10.1364/FTS.2009.JMA3

/Wagner et al., 2012/ Wagner, W., Dorigo, W., de Jeu, R., Parinussa, R., Scarrott, R., Kimmo, Lahoz, W., Doubková, M., Dwyer, N. and Barrett, B.: ESA Soil Moisture CCI: Comprehensive Error Characterisation Report. [online] Available from: http://www.esa-soilmoisture-cci.org/sites/default/files/documents/public/Deliverables%20-

%20CCI%20SM%201/20120521\_CCI\_Soil\_Moisture\_D1.2.1\_CECR\_v.0.7.pdf (Accessed 25 January 2016), 2012.

/Wunch et al., 2015/ Wunch, D., Toon, G.C., Sherlock, V., Deutscher, N.M., Liu, X., Feist, D.G., Wennberg, P.O., The Total Carbon Column Observing Network's GGG2014 Data Version. Carbon Dioxide Information Analysis Center, Oak Ridge National Laboratory, Oak Ridge, Tennessee, USA (available at: doi:10.14291/tccon.ggg2014.documentation.R0/1221662), 2015.