

ESA Climate Change Initiative "Plus" (CCI+)

# **Product User Guide Version 4.1 (PUGv4.1)**

# for the FOCAL XCO<sub>2</sub> OCO-2 Data Product CO2\_OC2\_FOCA (v10.1)

for the Essential Climate Variable (ECV)

# Greenhouse Gases (GHG)

Authors:

Maximilian Reuter (<u>mreuter@iup.physik.uni-bremen.de</u>) and Michael Hilker (<u>mhilker@iup.physik.uni-bremen.de</u>) and Michael Buchwitz (<u>buchwitz@uni-bremen.de</u>) Institute of Environmental Physics (IUP) / Institute of Remote Sensing (IFE), University of Bremen (UB), Bremen, Germany

The further development of the FOCAL retrieval algorithm and corresponding OCO-2 data processing and analysis is co-funded by:



ESA via CCI project GHG-CCI+

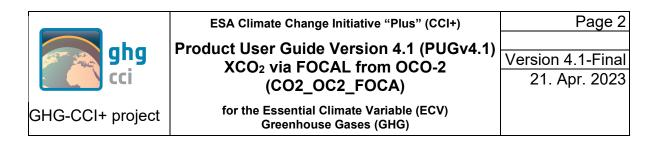


VERIFY

EUMETSAT via the FOCAL-CO2M study

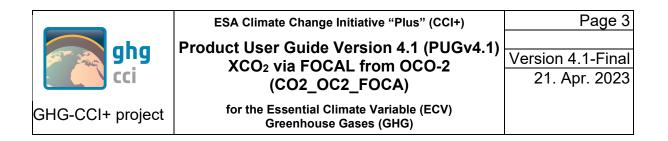
The **European Commission** via the H2020 project **VERIFY** (Grant Agreement No. 776810)





#### Change log

| Version Nr.     | Date          | Status       | Reason for change                                                |
|-----------------|---------------|--------------|------------------------------------------------------------------|
| Version 1       | 8. Oct. 2018  | Final        | New document for FOCAL<br>v08 initial data set 2015-<br>2016     |
| Version 2       | 29. Nov. 2019 | Final        | Update for FOCAL v08<br>extended data set 2015-<br>2018          |
| Version 3 Draft | 16. Nov. 2020 | Draft        | New data set FOCAL v09<br>2015-2019                              |
| Version 3       | 25. Jan. 2021 | Final        | Updated equation<br>numbering                                    |
| Version 4       | 06. Feb. 2023 | As submitted | New data set FOCAL v10<br>2014-2021                              |
| Version 4.1     | 21. Apr. 2023 | Final        | Updated data set FOCAL<br>v10.1 with improved bias<br>correction |



# **Table of Contents**

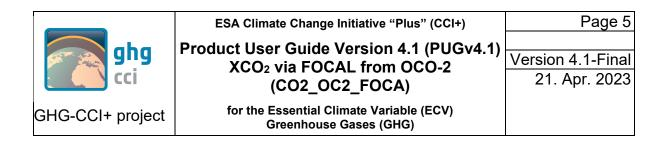
| 1 | F   | Purpose of document                      | 1 |
|---|-----|------------------------------------------|---|
| 2 | C   | Drbiting Carbon Observatory 2 (OCO-2)    | 5 |
| 3 | F   | Retrieval algorithm FOCAL                | 5 |
| 4 | C   | Description of data format               | 7 |
| 5 | ι   | Jsage of averaging kernels1 <sup>2</sup> | 1 |
|   | 5.1 | Comparison with models1                  | 1 |
|   | 5.2 | 2 Comparison with other measurements12   | 2 |
| 6 | Ċ   | Quick looks                              | 4 |
| 7 | А   | Acknowledgements                         | 7 |
| 8 | F   | References                               | 3 |

|                   | ESA Climate Change Initiative "Plus" (CCI+)                                                         |                                    |
|-------------------|-----------------------------------------------------------------------------------------------------|------------------------------------|
| <b>ghg</b><br>cci | Product User Guide Version 4.1 (PUGv4.1)<br>XCO <sub>2</sub> via FOCAL from OCO-2<br>(CO2_OC2_FOCA) | Version 4.1-Final<br>21. Apr. 2023 |
| GHG-CCI+ project  | for the Essential Climate Variable (ECV)<br>Greenhouse Gases (GHG)                                  |                                    |

# 1 Purpose of document

The purpose of this document is to describe a global atmospheric carbon dioxide  $(CO_2)$  data set as retrieved from NASA's OCO-2 satellite mission. The data product is the column-averaged dry-air mole fraction of CO<sub>2</sub>, denoted XCO<sub>2</sub> (in parts per million, ppm). The XCO<sub>2</sub> data set has been retrieved using University of Bremen's FOCAL algorithm for OCO-2 v10.1.

This document describes the data set, including the product file format, and provides the user with important information on how to use the FOCAL data.



# 2 Orbiting Carbon Observatory 2 (OCO-2)

The Orbiting Carbon Observatory-2 (OCO-2) (e.g., **/Eldering et al., 2017**/ and references given therein) was launched in 2014 aiming at continuing and improving XCO<sub>2</sub> observations from space. XCO<sub>2</sub> is the column-averaged dry-air mole fraction of carbon dioxide (CO<sub>2</sub>) (typically reported in parts per million (ppm)).

As part of the A-train satellite constellation, OCO-2 flies in a sun-synchronous orbit crossing the equator at 13:36 local time. OCO-2 measures one polarization direction of the solar backscattered radiance in three independent wavelength bands: the O<sub>2</sub>-A band at around 760 nm (band1) with a spectral resolution of about 0.042 nm and a spectral sampling of about 0.015 nm, the weak CO<sub>2</sub> band at around 1610 nm (band2) with a spectral resolution of about 0.080 nm and a spectral sampling of about 0.031 nm, and the strong CO<sub>2</sub> band at around 2060 nm (band3) with a spectral resolution of about 0.103 nm and a spectral sampling of about 0.040 nm.

OCO-2 is operated in a near-push-broom fashion and has eight footprints across track measured with an integration time of 0.333 s (i.e., 3 across track scan lines per second). The instrument's spatial resolution at ground is 1.29 km across track and 2.25 km along track.

For more information on the OCO-2 instrument please see /**Eldering et al., 2017**/ and references given therein and NASA's OCO-2 website (<u>https://www.nasa.gov/mission\_pages/oco2/index.html</u>).

|                   | ESA Climate Change Initiative "Plus" (CCI+)                                                         | Page 6                             |
|-------------------|-----------------------------------------------------------------------------------------------------|------------------------------------|
| <b>ghg</b><br>cci | Product User Guide Version 4.1 (PUGv4.1)<br>XCO <sub>2</sub> via FOCAL from OCO-2<br>(CO2_OC2_FOCA) | Version 4.1-Final<br>21. Apr. 2023 |
| GHG-CCI+ project  | for the Essential Climate Variable (ECV)<br>Greenhouse Gases (GHG)                                  |                                    |

# 3 Retrieval algorithm FOCAL

The fast atmospheric trace gas retrieval (FOCAL) for OCO-2 has been setup to retrieve XCO<sub>2</sub> by analyzing hyper spectral solar backscattered radiance measurements of NASA's OCO-2 satellite. FOCAL includes a radiative transfer model which has been developed to approximate light scattering effects by multiple scattering at an optically thin scattering layer. This reduces the computational costs by several orders of magnitude. FOCAL's radiative transfer model is utilized to simulate the radiance and its derivative according to several geophysical parameters in all three OCO-2 spectral bands.

FOCAL's radiative transfer and retrieval technique has initially been described by /Reuter et al., 2017a/ and its first application to OCO-2 data by /Reuter et al., 2017b/. Since then, many minor and major algorithm improvements have been implemented and documented in the most recent version of the CO2\_OC2\_FOCA algorithm theoretical basis document /ATBDv4.1, 2023/. Furthermore, the most recent version of the end-to-end ECV uncertainty budget document for the CO2\_OC2\_FOCA data product /E3UBv4.1, 2023/ comprises important information on the data reliability. This includes an assessment of stochastic and potential systematic uncertainties based on results of a thorough validation, analyses of simulated observations, and a model comparison.

Additional information on FOCAL can also be obtained from the FOCAL website (<u>http://www.iup.uni-bremen.de/~mreuter/focal.php</u>).

|                   | ESA Climate Change Initiative "Plus" (CCI+)                                                         | Page 7                             |
|-------------------|-----------------------------------------------------------------------------------------------------|------------------------------------|
| <b>ghg</b><br>cci | Product User Guide Version 4.1 (PUGv4.1)<br>XCO <sub>2</sub> via FOCAL from OCO-2<br>(CO2_OC2_FOCA) | Version 4.1-Final<br>21. Apr. 2023 |
| GHG-CCI+ project  | for the Essential Climate Variable (ECV)<br>Greenhouse Gases (GHG)                                  |                                    |

#### 4 Description of data format

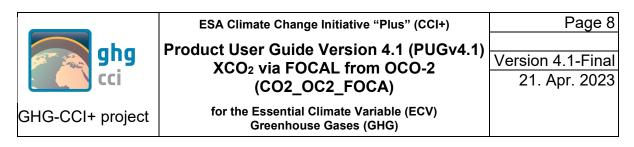
The data product is a level 2 (L2, i.e., individual soundings) product, i.e., it contains detailed information such as XCO<sub>2</sub> and its uncertainty, time, latitude, longitude, averaging kernel, a priori profile, etc. for each individual satellite sounding. Additionally, the data product includes information on XH<sub>2</sub>O which is a by-product of the XCO<sub>2</sub> retrieval.

The data content is conform with ESA's Product Specification Document (PSD) for the Essential Climate Variable (ECV) Greenhouse Gases (GHG) /**Buchwitz et al., 2014**/. It is the baseline for the satellite-derived Level 2 XCO<sub>2</sub> data products generated in the framework of ESA's Climate Change Initiative (<u>https://climate.esa.int/en/projects/ghgs/</u>) (e.g., /**Buchwitz et al., 2017**/) and, more recently, for the Copernicus Climate Change Service (C3S, <u>https://climate.copernicus.eu</u>) (e.g., /**Buchwitz et al., 2018**/).

The data format is NetCDF-4 classic (Network Common Data Format 4 classic) and the product is in-line with CF (Climate and Forecasting) convention 1.6. NetCDF is a binary machine-independent file format widely used for storing and exchanging scientific data. It is supported and maintained by the Unidata Program Center (https://www.unidata.ucar.edu/software/netcdf/). Programming interfaces exist for basically all wide-spread higher programming languages such as C++, Fortran, Java, Python, IDL, MATLAB, R, etc. There are also cross-platform tools like NASA's Panoply (https://www.giss.nasa.gov/tools/panoply) or HDFView from the HDF Group (https://www.hdfgroup.org/downloads/hdfview) allowing to browse through the content of NetCDF files and visually inspect the included data.

All stored FOCAL parameters are explained in each file making the product essentially self-explaining. For each day one separate file has been generated. The data set has a yearly volume of typically 7.3GB and covers the time period 09/2014 – 02/2022. The file names consist of the processing institute (IUP = Institute of Environmental Physics, University of Bremen), the essential climate variable (GHG = greenhouse gases), processing level (L2), primary target gas (CO2), sensor (OCO-2), retrieval algorithm (FOCAL), date (YYYYMMDD), and the retrieval algorithm version (v10.1) all separated by hyphens (-). The file name extension is ".nc".

Example: IUP-GHG-L2-CO2-OCO-2-FOCAL-20210112-v10.1.nc



Beside several descriptive meta data entries, the FOCAL L2 NetCDF files include the data arrays listed and explained in Table 4.1.

Table 4.1: Data arrays within the FOCAL L2 NetCDF data files. Name: Name of the data array. Type: Primitive data type. Dimension: Dimension of data array with n being the number of soundings within the file and m the number of profile layers which is always five for FOCAL v10.1. Unit: Physical unit. Description: Short description of the variable. All profiles are ordered from surface to TOA (top of atmosphere) and profile values represent layer averages within the corresponding pressure levels (layer boundaries).

| Name             | Туре           | Dimension | Unit            | Description                                                                                                     |
|------------------|----------------|-----------|-----------------|-----------------------------------------------------------------------------------------------------------------|
| sounding_id      | 64bit<br>int.  | n         | -               | Unique identifier for each<br>sounding as in NASA's<br>OCO-2 L1b data.                                          |
| footprint_index  | 64bit<br>int.  | n         | -               | Footprint index of the sounding (0-7).                                                                          |
| operation_mode   | string         | n         | -               | Two-letter abbreviation of<br>the science acquisition<br>mode: GL=glint, ND=nadir,<br>TG=target, XS=transition. |
| time             | 64bit<br>float | n         | second          | Measurement time in seconds since 01.01.1970 00:00:00                                                           |
| longitude        | 32bit<br>float | n         | degree<br>east  | Center of the measurement.<br>Range: [-180°, 180°].                                                             |
| vertex_longitude | 32bit<br>float | n x 4     | degree<br>east  | Corner longitudes (average of OCO-2's three spectral bands).                                                    |
| latitude         | 32bit<br>float | n         | degree<br>north | Center of the measurement.<br>Range: [-90°, 90°].                                                               |
| vertex_latitude  | 32bit<br>float | n x 4     | degree<br>north | Corner latitudes (average of OCO-2's three spectral bands).                                                     |



ESA Climate Change Initiative "Plus" (CCI+)

Page 9

Product User Guide Version 4.1 (PUGv4.1) XCO<sub>2</sub> via FOCAL from OCO-2 (CO2\_OC2\_FOCA)

Version 4.1-Final 21. Apr. 2023

GHG-CCI+ project

for the Essential Climate Variable (ECV) Greenhouse Gases (GHG)

| Name                  | Туре           | Dimension | Unit   | Description                                                                                                                                                                                                                                                                |
|-----------------------|----------------|-----------|--------|----------------------------------------------------------------------------------------------------------------------------------------------------------------------------------------------------------------------------------------------------------------------------|
| land_fraction         | 32bit<br>float | n         | -      | Range: [0, 1]                                                                                                                                                                                                                                                              |
| sensor_zenith_angle   | 32bit<br>float | n         | degree | The angle between the line<br>of sight to the sensor and<br>the local vertical.                                                                                                                                                                                            |
| solar_zenith_angle    | 32bit<br>float | n         | degree | The angle between the line<br>of sight to the sun and the<br>local vertical.                                                                                                                                                                                               |
| pressure_levels       | 32bit<br>float | n x (m+1) | hPa    | Boundaries of the averaging<br>kernel and mole fraction<br>profile layers (1 <sup>st</sup> element =<br>surface pressure).                                                                                                                                                 |
| pressure_weight       | 32bit<br>float | n x m     | -      | Layer dependent weights needed to apply the averaging kernels.                                                                                                                                                                                                             |
| xco2                  | 32bit<br>float | n         | ppm    | Retrieved column-average<br>dry-air mole fraction of<br>atmospheric carbon dioxide<br>(XCO <sub>2</sub> ).                                                                                                                                                                 |
| xco2_uncertainty      | 32Bit<br>float | n         | ppm    | 1-sigma uncertainty of the retrieved XCO <sub>2</sub> .                                                                                                                                                                                                                    |
| xco2_quality_flag     | 8bit<br>int.   | n         | -      | 0=good, 1=bad                                                                                                                                                                                                                                                              |
| xco2_averaging_kernel | 32Bit<br>float | n x m     | -      | Normalized column-<br>averaging kernel<br>representing the sensitivity<br>of the retrieved XCO <sub>2</sub> to the<br>atmospheric CO <sub>2</sub> mole<br>fraction profile. Values near<br>one are ideal and indicate<br>that the influence of the a<br>priori is minimal. |
| co2_profile_apriori   | 32Bit<br>float | n x m     | ppm    | CO <sub>2</sub> a priori dry-air mole<br>fraction profile needed to<br>apply the XCO <sub>2</sub> averaging<br>kernel.                                                                                                                                                     |



ESA Climate Change Initiative "Plus" (CCI+)

Page 10

#### Product User Guide Version 4.1 (PUGv4.1) XCO<sub>2</sub> via FOCAL from OCO-2 (CO2\_OC2\_FOCA)

Version 4.1-Final 21. Apr. 2023

GHG-CCI+ project

for the Essential Climate Variable (ECV) Greenhouse Gases (GHG)

| Name                  | Туре           | Dimension | Unit | Description                                                                                                                                                                                                                                                                  |
|-----------------------|----------------|-----------|------|------------------------------------------------------------------------------------------------------------------------------------------------------------------------------------------------------------------------------------------------------------------------------|
| xh2o                  | 32Bit<br>float | n         | ppm  | Retrieved column-average<br>dry-air mole fraction of<br>atmospheric water vapor<br>(XH <sub>2</sub> O).                                                                                                                                                                      |
| xh2o_uncertainty      | 32Bit<br>float | n         | ppm  | 1-sigma uncertainty of the retrieved XH <sub>2</sub> O.                                                                                                                                                                                                                      |
| xh2o_quality_flag     | 8bit<br>int.   | n         | -    | 0=good, 1=bad                                                                                                                                                                                                                                                                |
| xh2o_averaging_kernel | 32Bit<br>float | n x m     | -    | Normalized column-<br>averaging kernel<br>representing the sensitivity<br>of the retrieved XH <sub>2</sub> O to the<br>atmospheric H <sub>2</sub> O mole<br>fraction profile. Values near<br>one are ideal and indicate<br>that the influence of the a<br>priori is minimal. |
| h2o_profile_apriori   | 8bit<br>int.   | n x m     | ppm  | H <sub>2</sub> O a priori dry-air mole<br>fraction profile needed to<br>apply the XH <sub>2</sub> O averaging<br>kernel.                                                                                                                                                     |

|                   | ESA Climate Change Initiative "Plus" (CCI+)                                                         | Page 11                            |
|-------------------|-----------------------------------------------------------------------------------------------------|------------------------------------|
| <b>ghg</b><br>cci | Product User Guide Version 4.1 (PUGv4.1)<br>XCO <sub>2</sub> via FOCAL from OCO-2<br>(CO2_OC2_FOCA) | Version 4.1-Final<br>21. Apr. 2023 |
| GHG-CCI+ project  | for the Essential Climate Variable (ECV)<br>Greenhouse Gases (GHG)                                  |                                    |

### 5 Usage of averaging kernels

Each FOCAL XCO<sub>2</sub> retrieval comes with an estimate for its corresponding normalized column-averaging kernel representing the sensitivity of the retrieved XCO<sub>2</sub> to the atmospheric CO<sub>2</sub> mole fraction profile. Values near one are ideal and indicate that the influence of the a priori is minimal. A data user should consider making use of the averaging kernel (AK) information whenever highly accurate comparisons with models or other measurements with differing height sensitivities are in the study focus. Typical applications are the validation with other measurements, e.g., from the Total Carbon Column Observing Network (TCCON) or surface flux inverse modelling. For these applications, the correct usage of the AK information reduces the influence of the a priori, especially in situations with reduced sensitivity. For FOCAL this is typically the case in higher altitudes (e.g., within the stratosphere).

The same mathematical formalism as explained in the following sections can also be applied to FOCAL's XH<sub>2</sub>O data which is a byproduct of the XCO<sub>2</sub> retrieval. However, due to the usually lower accuracy and precision requirements of XH<sub>2</sub>O, it is less common to use the AK information.

#### 5.1 Comparison with models

When comparing the satellite-retrieved XCO<sub>2</sub> data product with model simulations the altitude sensitivity, i.e., the AKs of the satellite retrievals should be taken into account in order to achieve the most reliable results. The same is true for the observation operator of an inverse model computing surface fluxes (e.g., /Bergamaschi el al., 2007/).

Usually and as also described in **/PUGS**, 2019/, the AKs are used to compute the model's XCO<sub>2</sub> ( $\hat{x}^{mod}$ ) as the satellite would "see" it.

5-1 
$$\hat{x}^{mod} = \sum_{i=1}^{m} \left[ C_i^{apr} + A_i \left( C_i^{mod} - C_i^{apr} \right) \right] w_i$$

Here  $C^{apr}$  and  $C^{mod}$  represent the atmospheric CO<sub>2</sub> dry-air mole fraction profiles of the a priori of the satellite retrieval and of the model simulation, respectively. *A* is the

|                   | ESA Climate Change Initiative "Plus" (CCI+)                                                         | Page 12                            |
|-------------------|-----------------------------------------------------------------------------------------------------|------------------------------------|
| <b>ghg</b><br>cci | Product User Guide Version 4.1 (PUGv4.1)<br>XCO <sub>2</sub> via FOCAL from OCO-2<br>(CO2_OC2_FOCA) | Version 4.1-Final<br>21. Apr. 2023 |
| GHG-CCI+ project  | for the Essential Climate Variable (ECV)<br>Greenhouse Gases (GHG)                                  |                                    |

averaging kernel of the satellite retrieval, and w the pressure weight. The summation goes over all m = 5 layers of the FOCAL retrieval.

 $C^{apr}$ , *A*, and *w* come from the FOCAL satellite product without the need for modifications. Usually only the model's CO<sub>2</sub> dry-air mole fraction profile layering has to be adapted in advance to match FOCAL's layering. This can be achieved by using FOCAL's pressure levels in order to compute the model's average CO<sub>2</sub> dry-air mole fraction in-between each of two consecutive FOCAL pressure levels.

In this step, one should pay attention to maintain the number of particles in the atmospheric column. As a cross-check, it should be ensured that the XCO<sub>2</sub> of the unmodified model profile agrees with the XCO<sub>2</sub> of the new profile with FOCAL layering. The XCO<sub>2</sub> of the new profile simply corresponds to the profile's average, because FOCAL's layering is defined to have the same number of dry-air particles within each layer.

#### 5.2 **Comparison with other measurements**

Also when comparing the satellite-retrieved XCO<sub>2</sub> data product with other measurements with a different altitude sensitivity, the AKs should be taken into account in order to achieve the most reliable results. This is usually done, e.g., for validation studies like that of /**Reuter et al. (2020)**/ comparing multiple satellite retrieved data sets with TCCON ground based remote sensing data.

A common approach is to adjust the different data sets as if they all share a common a priori. If the common a priori is that of FOCAL, no modifications of the FOCAL data are needed. As this is generally not the case, the following equation can be used to approximate the XCO<sub>2</sub> ( $\hat{x}^{foc}$ ) that FOCAL would have retrieved when using the atmospheric CO<sub>2</sub> dry-air mole fraction profile  $C^{com}$  as (common) a priori instead of FOCAL's original a priori profile  $C^{apr}$ .

5-2 
$$\hat{x}^{foc} = X^{foc} + \sum_{i=1}^{m} (1 - A_i) (C_i^{com} - C_i^{apr}) w_i$$

 $X^{foc}$  is FOCAL's unmodified XCO<sub>2</sub> retrieval result, *A* is the averaging kernel of the FOCAL retrieval, and *w* its pressure weight. The summation goes over all m = 5 layers of the FOCAL retrieval.

 $C^{apr}$ , *A*, and *w* come from the FOCAL satellite product without the need for modifications. Usually only the common a priori CO<sub>2</sub> dry-air mole fraction profile

|                   | Page 13                                                                                             |                                    |
|-------------------|-----------------------------------------------------------------------------------------------------|------------------------------------|
| <b>ghg</b><br>cci | Product User Guide Version 4.1 (PUGv4.1)<br>XCO <sub>2</sub> via FOCAL from OCO-2<br>(CO2_OC2_FOCA) | Version 4.1-Final<br>21. Apr. 2023 |
| GHG-CCI+ project  | for the Essential Climate Variable (ECV)<br>Greenhouse Gases (GHG)                                  |                                    |

layering has to be adapted in advance to match FOCAL's layering. This can be achieved by using FOCAL's pressure levels in order to compute the average CO<sub>2</sub> dry-air mole fraction of the common a priori in-between each of two consecutive FOCAL pressure levels.

In this step, one should pay attention to maintain the number of particles in the atmospheric column. As a cross-check, it should be ensured that the XCO<sub>2</sub> of the unmodified common a priori profile agrees with the XCO<sub>2</sub> of the adapted common a priori profile with FOCAL layering. The XCO<sub>2</sub> of the adapted profile corresponds simply to the profile's average, because FOCAL's layering is defined to have the same number of dry-air particles within each layer.

If the adjusted FOCAL XCO<sub>2</sub> ( $\hat{x}^{foc}$ ) is going to be compared with other remote sensing retrieval results sharing the same common a priori  $C^{com}$ , the influence of the smoothing error can be reduced according to **/Wunch et al., 2011**/. Analog to Eq. 5-1), one can compute what FOCAL would "see" given the retrieved profile of the other measurement as truth.

5-3 
$$\hat{x}^{mea} = \sum_{i=1}^{m} [C_i^{com} + A_i (C_i^{mea} - C_i^{com})] w_i$$

In this equation,  $\hat{x}^{mea}$  is the adjusted other measurement as FOCAL would "see" it,  $C^{com}$  the common a priori profile, *A* FOCAL's averaging kernel, *w* FOCAL's pressure weight, and  $C^{mea}$  the retrieved CO<sub>2</sub> profile of the measurement to be compared with.

Of course, this is only possible if  $C^{mea}$  is known, which is not always the case. If the other measurement is based on a profile scaling retrieval (as for example TCCON GGG2014), one can compute  $C^{mea}$  from the retrieved scaling factor  $\gamma = X^{mea}/X^{com}$  by:

5-4 
$$C^{mea} = \gamma \ C^{com} = \frac{x^{mea}}{x^{com}} \ C^{com}$$

with  $X^{mea}$  being the unmodified XCO<sub>2</sub> of the profile scaling retrieval before applying Eq. 5-3. Generally, it cannot be expected that  $C^{mea}$  has the same layering as the FOCAL profiles, therefore it has to be adapted in advance to match FOCAL's layering as described above. It shall be noted that the influence of applying Eq. 5-3 is usually very minor.

|                   | ESA Climate Change Initiative "Plus" (CCI+)                                                         | Page 14                            |
|-------------------|-----------------------------------------------------------------------------------------------------|------------------------------------|
| <b>ghg</b><br>cci | Product User Guide Version 4.1 (PUGv4.1)<br>XCO <sub>2</sub> via FOCAL from OCO-2<br>(CO2_OC2_FOCA) | Version 4.1-Final<br>21. Apr. 2023 |
| GHG-CCI+ project  | for the Essential Climate Variable (ECV)<br>Greenhouse Gases (GHG)                                  |                                    |

#### 6 Quick looks

In this section, we show how the quality filtered and bias corrected FOCAL XCO<sub>2</sub> data product "looks like" by showing a selection of overpasses of local CO<sub>2</sub> enhancements, global monthly maps, and time series in three latitude bands. New users may find it helpful to reproduce some of these figures to ensure that no obvious errors are being made when reading and handling the FOCAL data.

The scenes of the local XCO<sub>2</sub> enhancements (Figure 6.1) are the same as two of the scenes analyzed by /**Reuter et al., 2019**/ who found similarly large enhancements in NASA's operational bias-corrected OCO-2 L2 Lite XCO<sub>2</sub> product v9 /**Kiel et al., 2019**/.

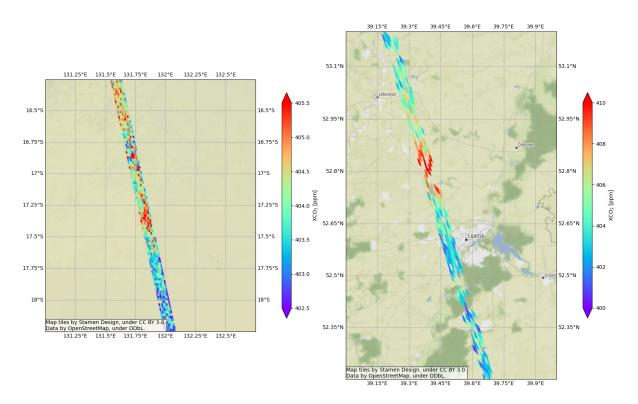
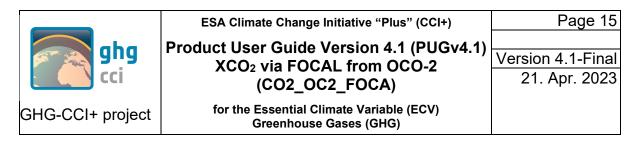


Figure 6.1: **Left)** Local XCO<sub>2</sub> enhancement due to emissions of Australian wildfires (May 5, 2018, 05:00 UTC). **Right)** Local XCO<sub>2</sub> enhancement due to the emissions of the TEC-2 Lipetsk power plant in Russia (August 25, 2018, 10:15 UTC).



Each sub-figure of Figure 6.2 shows one month of FOCAL XCO<sub>2</sub> data arithmetically averaged on a 2.5° x 2.5° grid. The figures illustrate for two years (2018 and 2020) and two months (April and August) the sampling and large scale XCO<sub>2</sub> patterns of the FOCAL data. As to be expected, FOCAL shows larger XCO<sub>2</sub> values in the northern hemisphere than in the southern hemisphere at the beginning of the growing season in April and vice versa at the end of the growing season in August. As an additional information, the sub-figures also show the number of soundings. The sampling of the FOCAL data is sparser in Brasilia partly because of the south Atlantic anomaly and in high latitudes because of the unfavorable illumination conditions in these regions. Sampling and large scale XCO<sub>2</sub> patterns are similar in 2018 and 2020.

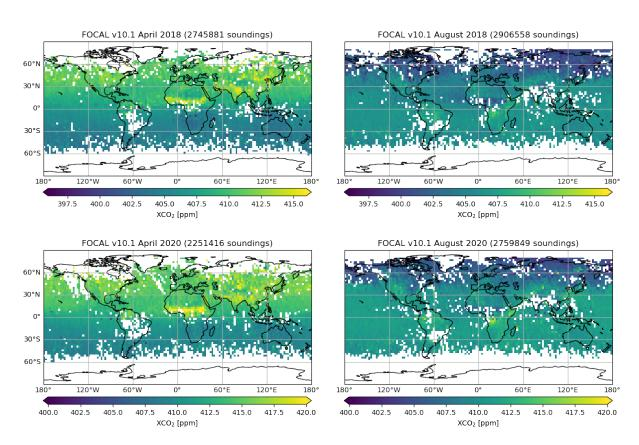


Figure 6.2: FOCAL XCO<sub>2</sub> data of April 2018 (top, left), August 2018 (top right), April 2020 (bottom, left), and August 2020 (bottom, right) gridded 2.5° x 2.5° by arithmetic averaging.

|                   | ESA Climate Change Initiative "Plus" (CCI+)                                                         | Page 16                            |
|-------------------|-----------------------------------------------------------------------------------------------------|------------------------------------|
| <b>ghg</b><br>cci | Product User Guide Version 4.1 (PUGv4.1)<br>XCO <sub>2</sub> via FOCAL from OCO-2<br>(CO2_OC2_FOCA) | Version 4.1-Final<br>21. Apr. 2023 |
| GHG-CCI+ project  | for the Essential Climate Variable (ECV)<br>Greenhouse Gases (GHG)                                  |                                    |

Figure 6.3 shows seven year time series of daily FOCAL XCO<sub>2</sub> averages of all soundings of the northern hemisphere, tropics, and the southern hemisphere. One can clearly see the distinct seasonal cycle of the northern hemisphere which is mainly caused by photosynthesis and respiration of the terrestrial vegetation. One can also see the continuous year-to-year increase due to the anthropogenic CO<sub>2</sub> emissions and also that the northern hemispheric CO<sub>2</sub> values are larger on average than the southern hemispheric values, because of the majority of anthropogenic sources being located on the northern hemisphere.

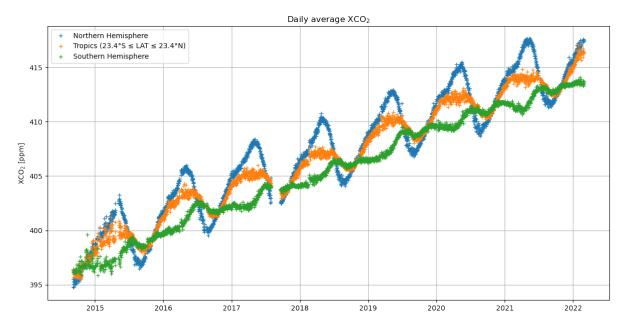


Figure 6.3: FOCAL XCO<sub>2</sub> daily averages of the northern hemisphere (latitude  $\ge 0^{\circ}$ N), southern hemisphere (latitude  $< 0^{\circ}$ N), and the tropics (-23.4°N  $\le$  latitude  $\le 23.4^{\circ}$ N).

|                   | ESA Climate Change Initiative "Plus" (CCI+)                                                         | Page 17                            |
|-------------------|-----------------------------------------------------------------------------------------------------|------------------------------------|
| <b>ghg</b><br>cci | Product User Guide Version 4.1 (PUGv4.1)<br>XCO <sub>2</sub> via FOCAL from OCO-2<br>(CO2_OC2_FOCA) | Version 4.1-Final<br>21. Apr. 2023 |
| GHG-CCI+ project  | for the Essential Climate Variable (ECV)<br>Greenhouse Gases (GHG)                                  |                                    |

# 7 Acknowledgements

The FOCAL OCO-2 XCO<sub>2</sub> retrieval development, data processing and analysis has received co-funding from ESA's Climate Change Initiative (CCI+) via project GHG-CCI+ (contract 4000126450/19/I-NB, <u>https://climate.esa.int/en/projects/ghgs</u>), EUMETSAT via the FOCAL-CO2M study (contract EUM/CO/19/4600002372/RL), the European Union via the Horizon 2020 (H2020) projects VERIFY (Grant Agreement No. 776810, <u>http://verify.lsce.ipsl.fr</u>) and CHE (Grant Agreement No. 776186, <u>https://www.che-project.eu</u>), and by the State and the University of Bremen.

The following data sets have been used for the FOCAL OCO-2 XCO<sub>2</sub> retrieval development, data processing and analysis. The OCO-2 data were produced by the OCO-2 project at the Jet Propulsion Laboratory, California Institute of Technology, and obtained from the OCO-2 data archive maintained at the NASA Goddard Earth Science Data and Information Services Center. NASA provided the MODIS L2 collection 6 MYD35 cloud mask data. ABSCO cross sections were provided by NASA and the ACOS/OCO-2 team. ECMWF provided the used meteorological profiles. The used solar spectra were made available by R. L.Kurucz and G.C. Toon. The used chlorophyll fluorescence spectrum has been published by U.Rascher. TCCON data were obtained from the TCCON Data Archive, hosted by the Carbon Dioxide Information Analysis Center (CDIAC).

|                   | ESA Climate Change Initiative "Plus" (CCI+)                                                         | Page 18                            |
|-------------------|-----------------------------------------------------------------------------------------------------|------------------------------------|
| <b>ghg</b><br>cci | Product User Guide Version 4.1 (PUGv4.1)<br>XCO <sub>2</sub> via FOCAL from OCO-2<br>(CO2_OC2_FOCA) | Version 4.1-Final<br>21. Apr. 2023 |
| GHG-CCI+ project  | for the Essential Climate Variable (ECV)<br>Greenhouse Gases (GHG)                                  |                                    |

#### 8 References

/ATBDv4.1, 2023/ M. Reuter, M. Hilker, S. Noël, M. Buchwitz, O. Schneising, H. Bovensmann, and J. P. Burrows: Algorithm Theoretical Basis Document Version 4.1 (ATBDv4.1) - Retrieval of XCO2 from the OCO-2 satellite using the Fast Atmospheric Trace Gas Retrieval (FOCAL), ESA Climate Change Initiative "Plus" (CCI+) for the Essential Climate Variable (ECV) Greenhouse Gases (GHG), ESA GHG CCI+, 2023

/Bergamaschi el al., 2007/ Bergamaschi, P., C. Frankenberg, J. F. Meirink, M. Krol, F. Dentener, T. Wagner, U. Platt, J. O. Kaplan, S. Körner, M. Heimann, E. J. Dlugokencky, and A. Goede, Satellite chartography of atmospheric methane from SCIAMACHY on board ENVISAT: 2. Evaluation based on inverse model simulations, J. Geophys. Res., Vol. 112, D02304, doi:10.1029/2006JD007268, 2007.

/Buchwitz et al., 2014/ Buchwitz, M., R. Detmers, M. Reuter, H. Boesch, F. Chevallier, B. Dils, C. Frankenberg, O. Hasekamp, S. Houweling, G. Lichtenberg, J. Marshall, R. Parker, O. Schneising, C. O'Dell, ESA Climate Change Initiative (CCI) Product Specification Document (PSD) for the Essential Climate Variable (ECV) Greenhouse Gases (GHG), 6-June-2014, Version 3, 2014. Link: https://www.iup.uni-bremen.de/carbon\_ghg/docs/GHG-CCIplus/PSD/PSDv3\_GHG-CCI\_final.pdf

/Buchwitz et al., 2017/ Buchwitz, M., Reuter, M., Schneising, O., Hewson, W., Detmers, R. G., Boesch, H., Hasekamp, O. P., Aben, I., Bovensmann, H., Burrows, J. P., Butz, A., Chevallier, F., Dils, B., Frankenberg, C., Heymann, J., Lichtenberg, G., De Mazière, M., Notholt, J., Parker, R., Warneke, T., Zehner, C., Griffith, D. W. T., Deutscher, N. M., Kuze, A., Suto, H., and Wunch, D.: Global satellite observations of column-averaged carbon dioxide and methane: The GHG-CCI XCO<sub>2</sub> and XCH<sub>4</sub> CRDP3 data set, Remote Sensing of Environment 203, 276–295, http://dx.doi.org/10.1016/j.rse.2016.12.027, 2017.

/Buchwitz et al., 2018/ Buchwitz, M., Reuter, M., Schneising, O., Bovensmann, H., Burrows, J. P., Boesch, H., Anand, J., Parker, R., Detmers, R. G., Aben, I., Hasekamp, O. P., Crevoisier, C., Armante, R., Zehner, C., Schepers, D., Copernicus Climate Change Service (C3S) Global Satellite Observations of Atmospheric Carbon Dioxide and Methane, Adv. Astronaut. Sci. Technol., https://doi.org/10.1007/s42423-018-0004-6, 2018.

|                   | ESA Climate Change Initiative "Plus" (CCI+)                                                         | Page 19                            |
|-------------------|-----------------------------------------------------------------------------------------------------|------------------------------------|
| <b>ghg</b><br>cci | Product User Guide Version 4.1 (PUGv4.1)<br>XCO <sub>2</sub> via FOCAL from OCO-2<br>(CO2_OC2_FOCA) | Version 4.1-Final<br>21. Apr. 2023 |
| GHG-CCI+ project  | for the Essential Climate Variable (ECV)<br>Greenhouse Gases (GHG)                                  |                                    |

**/E3UBv4.1, 2023**/ M. Reuter, M. Hilker and the GHG-CCI group at IUP: ESA Climate Change Initiative "Plus" (CCI+) End-to-End ECV Uncertainty Budget Version 4.1 (E3UBv4.1) for the FOCAL XCO2 OCO-2 Data Product CO2\_OC2\_FOCA for the Essential Climate Variable (ECV) Greenhouse Gases (GHG), ESA GHG CCI+, 2023

**/Eldering et al., 2017**/ Eldering, A., O'Dell, C.W., Wennberg, P.O., Crisp, D., Gunson, M.R., Viatte, C., Avis, C., Braverman, A., Castano, R., Chang, A., et al., The Orbiting Carbon Observatory-2: First 18 months of science data products, Atmos. Meas. Tech., 10, 549, 2017.

/**Kiel et al., 2019**/ Kiel, M., O'Dell, C. W., Fisher, B., Eldering, A., Nassar, R., MacDonald, C. G., and Wennberg, P. O.: How bias correction goes wrong: measurement of XCO<sub>2</sub> affected by erroneous surface pressure estimates, Atmos. Meas. Tech., 12, 2241–2259, https://doi.org/10.5194/amt-12-2241-2019, 2019.

**/PUGS, 2019**/ Buchwitz, M., Aben, I., J., Armante, R., Boesch, H., Crevoisier, C., Di Noia, A., Hasekamp, O. P., Reuter, M., Schneising-Weigel, O., Wu, L., Product User Guide and Specification (PUGS) – Main document for Greenhouse Gas (GHG: CO2 & CH4) data set CDR 3 (2003-2018), C3S project C3S\_312b\_Lot2\_DLR, v3.0, 2019.

/**Reuter et al., 2017a**/ Reuter, M., M. Buchwitz, O. Schneising, S. Noël, V. Rozanov, H. Bovensmann, J. P. Burrows, A Fast Atmospheric Trace Gas Retrieval for Hyperspectral Instruments Approximating Multiple Scattering - Part 1: Radiative Transfer and a Potential OCO-2 XCO<sub>2</sub> Retrieval Setup, Remote Sens., 9, 1159, doi:10.3390/rs9111159, 2017.

/**Reuter et al., 2017b**/ Reuter, M., M. Buchwitz, O. Schneising, S. Noël, H. Bovensmann, J. P. Burrows, A Fast Atmospheric Trace Gas Retrieval for Hyperspectral Instruments Approximating Multiple Scattering - Part 2: Application to XCO<sub>2</sub> Retrievals from OCO-2, Remote Sens., 9, 1102, doi:10.3390/rs9111102, 2017.

/**Reuter et al., 2019**/ M. Reuter, M. Buchwitz, O. Schneising, S. Krautwurst, C.W. O'Dell, A. Richter, H. Bovensmann, and J.P. Burrows: Towards monitoring localized CO<sub>2</sub> emissions from space: co-located regional CO<sub>2</sub> and NO<sub>2</sub> enhancements observed by the OCO-2 and S5P satellites, Atmos. Chem. Phys., https://www.atmos-chem-phys.net/19/9371/2019, 2019

/Reuter et al., 2020/ M. Reuter, M. Buchwitz, O. Schneising, S. Noël, H. Bovensmann, J.P. Burrows, H. Boesch, A. Di Noia, J. Anand, R.J. Parker, P. Somkuti, L. Wu, O.P. Hasekamp, I. Aben, A. Kuze, H. Suto, K. Shiomi, Y. Yoshida, I.

|                   | ESA Climate Change Initiative "Plus" (CCI+)                                                         | Page 20                            |
|-------------------|-----------------------------------------------------------------------------------------------------|------------------------------------|
| <b>ghg</b><br>cci | Product User Guide Version 4.1 (PUGv4.1)<br>XCO <sub>2</sub> via FOCAL from OCO-2<br>(CO2_OC2_FOCA) | Version 4.1-Final<br>21. Apr. 2023 |
| GHG-CCI+ project  | for the Essential Climate Variable (ECV)<br>Greenhouse Gases (GHG)                                  |                                    |

Morino, D. Crisp, C.W. O'Dell, J. Notholt, C. Petri, T. Warneke, V.A. Velazco, N.M. Deutscher, D.W.T. Griffith, R. Kivi, D.F. Pollard, F. Hase, R. Sussmann, Y.V. Té, K. Strong, S. Roche, M.K. Sha, M. De Mazière, D.G. Feist, L.T. Iraci, C.M. Roehl, C. Retscher, and D. Schepers: Ensemble-based satellite-derived carbon dioxide and methane column-averaged dry-air mole fraction data sets (2003-2018) for carbon and climate applications, Atmos. Meas. Tech., https://www.atmos-meas-tech.net/13/789/2020, 2020

**/Wunch et al., 2011/** Wunch, D., Toon, G.C., Blavier, J.F.L., Washenfelder, R.A., Notholt, J., Connor, B.J., Griffith, D.W.T., Sherlock, V., Wennberg, P.O., The Total Carbon Column Observing Network (TCCON). Philos. Trans. R. Soc. Lond. Ser. A Math. Phys. Eng. Sci., 369, 2087–2112, 2011.

\*\*\* end of document