

climate change initiative

→ CLIMATE MODELLING USER GROUP

Vegetation phenology study and vegetation/hydrometeorology study

Daniele Peano (CMCC), Deborah Hemming & Rob King (MO)





CMUG Integration Meeting – 16 October 2024



ESA UNCLASSIFIED - For Official Use





O^{ngoing} WP5.2

Impacts and evaluation of vegetation phenology changes on observed and modelled land-atmosphere processes.



Task 5.2.1: Testing and feedback on preliminary LAI datasets













Main outcomes provided in the deliverable:

- Continuous exchange of information and feedbacks between users and developers;
- Request of clumping index to compute true LAI from the provided effective LAI;
- Preparation of spatial aggregation tool for LAI data;

Further details at WP5.2 poster and in Deliverable D2.0bv1(5.2.1)



























Task 5.2.1: Testing and feedback on preliminary LAI datasets











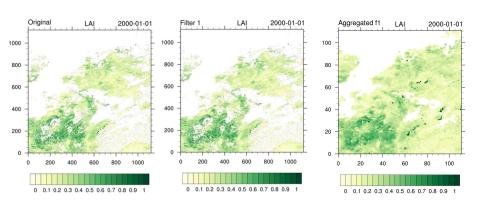


Main outcomes provided in the deliverable:

- Continuous exchange of information and feedbacks between users and developers;
- Request of clumping index to compute true LAI from the provided effective LAI;
- Preparation of spatial aggregation tool for LAI data;

- Filter the data base on quality;
- Weighted aggregation based on relative error;

$$LAI_{agg} = \frac{\sum_{i} \left(LAI_{i} / LAI_{re,i}^{2} \right)}{\sum_{i} \left(1 / LAI_{re,i}^{2} \right)}$$



Further details at WP5.2 poster and in Deliverable D2.0bv1(5.2.1)























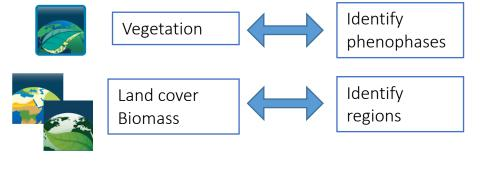




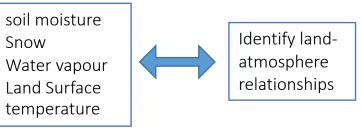


Task 5.2.2: Analyses of relationships between phenology and land-atmosphere processes









Further details at WP5.2 poster



































Task 5.2.2: Analyses of relationships between phenology and land-atmosphere processes





Vegetation



Identify phenophases



Land cover Biomass



Identify regions



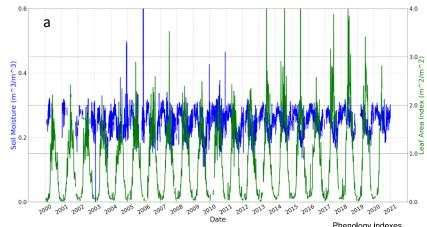
soil moisture Snow Water vapour Land Surface temperature



Identify landatmosphere relationships

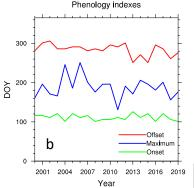
Further details at WP5.2 poster

Preliminary evaluations:



Comparison between

- a) LAI and SoilMoisture time series;
- b) Phenology indexes timeseries.

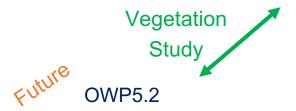






WP5.2

Impacts and evaluation of vegetation phenology changes on observed and modelled land-atmosphere processes.



Impacts and evaluation of vegetation phenology changes on observed and modelled land-atmosphere processes

– part 2



Task 5.2.3: Evaluation of CMIP ESMs



GOAL

Are ESMs able to capture the observed relationships and sensitivities between phenology and land-atmosphere processes?

Where, when and why are these modelled well or poorly?









Indicators and assessment from WP5.2 on CCI data



Apply to ESMs simulations, as done with offline simulations (e.g. Peano et al., 2021)

































Task 5.2.3: Evaluation of CMIP ESMs



GOAL

Are ESMs able to capture the observed relationships and sensitivities between phenology and land-atmosphere processes?

Where, when and why are these modelled well or poorly?

Organize into ESMValTool Recipe to be used with future ESM simulations









Indicators and assessment from WP5.2 on CCI data



Apply to ESMs simulations, as done with offline simulations (e.g. Peano et al., 2021)


































Ongoing WP5.2

Impacts and evaluation of vegetation phenology changes on observed and modelled land-atmosphere processes.



Impacts and evaluation of vegetation phenology changes on observed and modelled land-atmosphere processes – part 2



Assessment and evaluation of the role of vegetation on hydrometeorological processes in CMIP models

OWP 5.9.1: Data selection and tailoring OWP 5.9.2: CMIP ESMs evaluation



GOAL

Do ESMs capture observed spatio-temporal relationships between vegetation and hydrometeorological conditions?

Which locations and biomes exert a strong influence on vegetation-atmosphere exchanges of water and energy in CMIP ESMs?





ERA5 -Land

Assess relationships between water availability (land + atmosphere), snow distribution and timings, and vegetation distribution and timings







































